

Rule or Section of Unitary Plan	MAPS - ZONE
Subject Site (if applicable)	7 Piki Thompson Way, Otahuhu.
Legal Description (if applicable)	Lot 10 DP 17654, Lot 11 DP 17654 and Lot 12 DP 17654
Description of change	Rezone 7 Piki Thompson Way from Public Open Space - Conservation to Terrace Housing and Apartment Building Zone



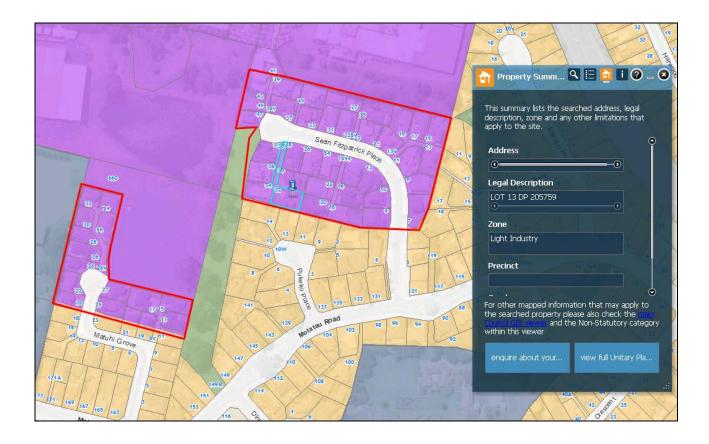


Rule or Section of Unitary Plan	MAPS - ZONE
Subject Site (if applicable)	15 Coronation Rd, Mangere
Legal Description (if applicable)	Section 1 SO 55577
Description of change	Rezone site to Mixed Housing Urban zone





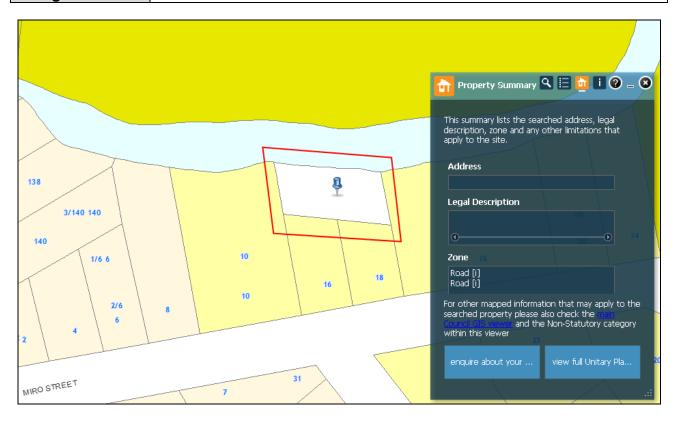
Subject Site	Matuhi Grove and Sean Fitzpatrick Place, Papatoetoe
(if applicable)	
Legal Description	Many
(if applicable)	
Description of	Rezone from Light Industry zone to Mixed Housing Suburban zone
change	







Subject Site	Site adjoining stream to north of 16-18 Miro Street, Drury (Slippery Creek
(if applicable)	Esplanade Reserve)
Legal Description	
(if applicable)	
Description of	Rezone from Road to Public Open Space – Conservation zone
change	·





Subject Site	4 Ayton Drive
(if applicable)	
Legal Description	Lot 16 DP58136
(if applicable)	
Description of	Rezone from Mixed Housing Suburban zone to Mixed Housing Urban zone
change	



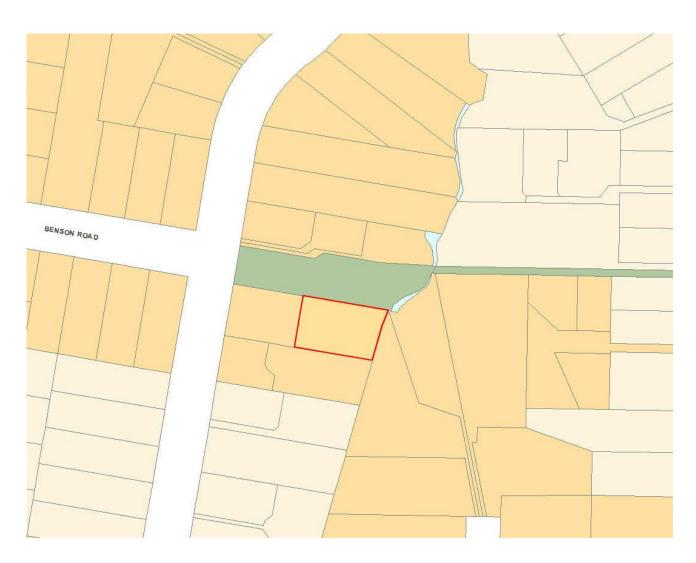


Subject Site	300 Pakuranga Road
(if applicable)	
Legal Description	Lot 13 DP 60095
(if applicable)	
Description of	Rezone from Mixed Housing Suburban zone to Mixed Housing Urban zone
change	



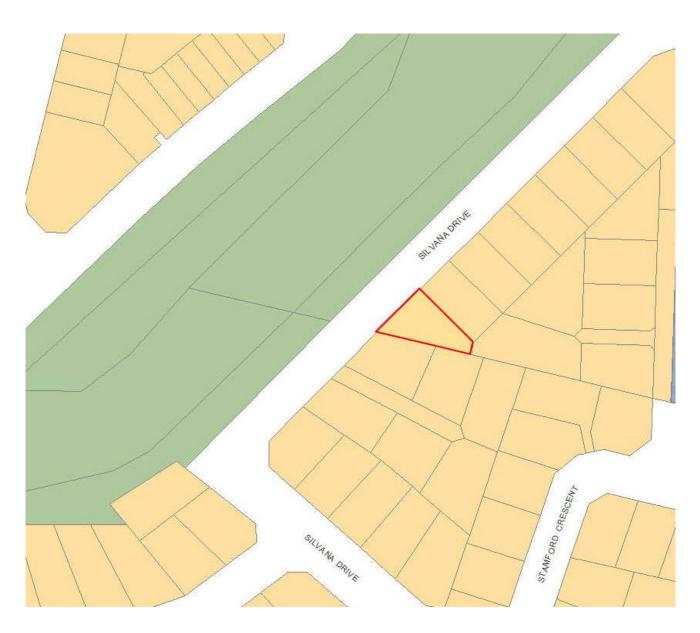


Rule or Section of Unitary Plan	MAPS - ZONE
Subject Site (if applicable)	49A Ngapuhi Road, Remuera
Legal Description (if applicable)	Lot 2 DP 409807
Description of change	Rezone to Single House zone





Rule or Section of Unitary Plan	MAPS - ZONE
Subject Site (if applicable)	
Legal Description (if applicable)	Lot 1 DP 460500 51 SILVANA DRV, FLAT BUSH
Description of change	Rezone to Single House zone





Rule or Section of Unitary Plan	MAPS - ZONE
Subject Site (if applicable)	1 Albert Street, Papakura
Legal Description (if applicable)	Lot 2 DP 108882
Description of change	Rezone to Single House zone



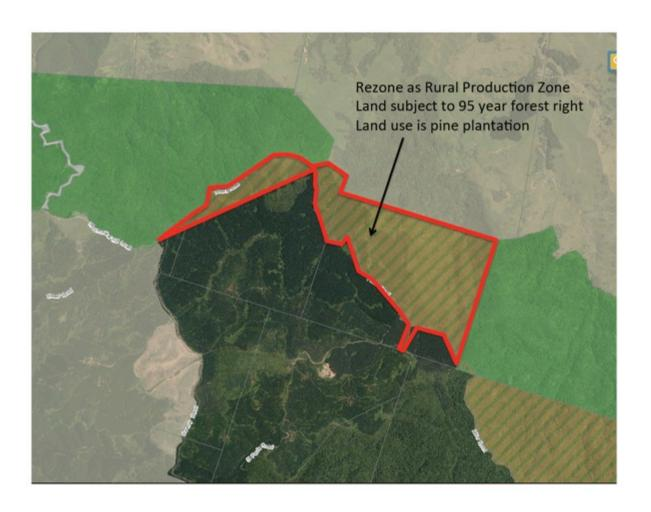
Hunua Forest Property Data for Proposed Unitary Plan Zone Changes.

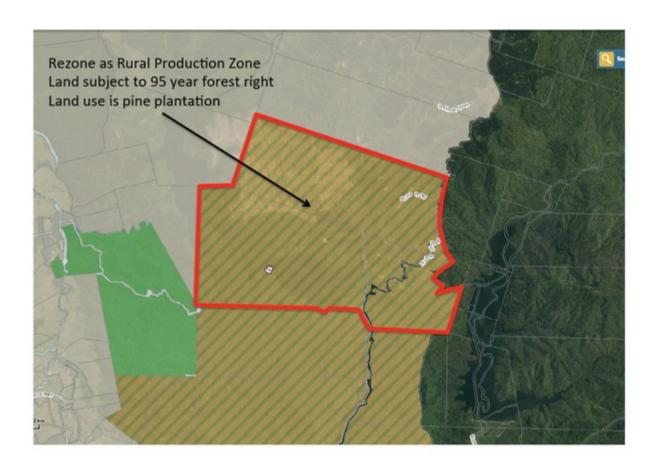
The attached data has been collated from the Auckland Councils GIS website http://maps.aucklandcouncil.govt.nz/aucklandcouncilviewer/.

Rezone the following parcels of land from Public Open Space - Conservation to Rural Production:

Hunua Forest, 201 Moumoukai Hill Rd, Clevedon:-

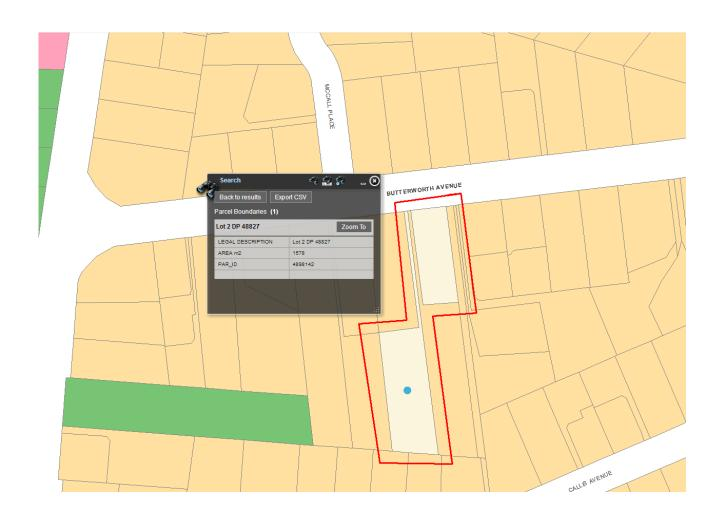
1	Area m2	202596
	Legal Description	Allotment 168 PSH of Otau
	PAR ID	4894501
2.	Area m2	3417
	Legal Description	Lot 1 DP 61276
	PAR ID	5017045
3.	Area m2	5231369
	Legal Description	Lot 1 DP 162670
	PAR ID	5054882
4.	Area m2	0
	Legal Description	Pt Kriripaka
	PAR ID	4748694
5.	Area m2	0
	Legal Description	Pt Kriripaka
	PAR ID	4797922
6	Area m2	26659
	Legal Description	Section 3 Blk XIII Wairoa SD
	PAR ID	4696535
7	Area m2	2901596
	Legal Description	Allotment 89 PSH of Otau
	PAR ID	4733436
8	Area m2	883226 Allotment 145 PSH of Otau
	Legal Description	
	PAR ID	5191646
9	Area m2	82126
	Legal Description	Allotment 90 PSH of Otau
	PAR ID	4806985
10	Area m2	0
	Legal Description	Lot 2 ALLT 90 PSH of Otau
	PAR ID	4942284
11	Area m2	2134717
	Legal Description	Allotment 91 PSH of Otau
	PAR ID	5111173





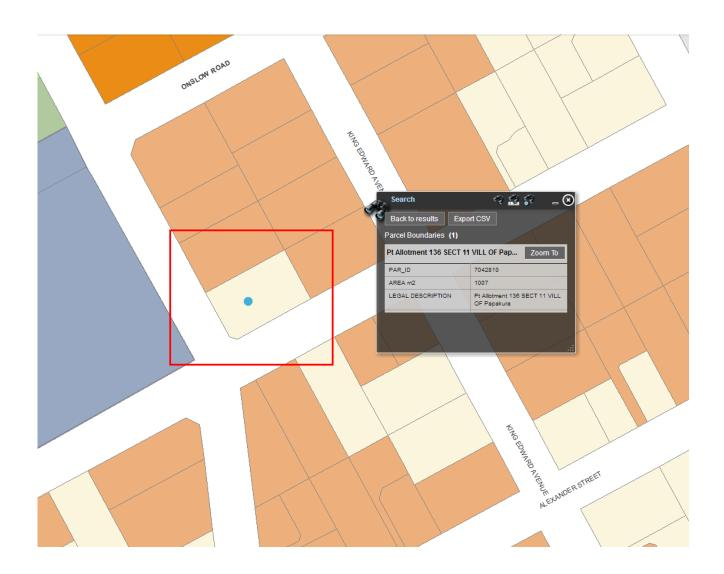


Rule or Section of Unitary Plan	MAPS – Zone
Subject Site (if	15a Butterworth Avenue, Papakura
applicable)	13a Butterworth Avenue, Papakura
Legal Description (if	Lot 4 DP 48827 (15a)
applicable)	Lot 2 DP 48827 (13a)
Description of change	Rezone to Mixed Housing Suburban zone



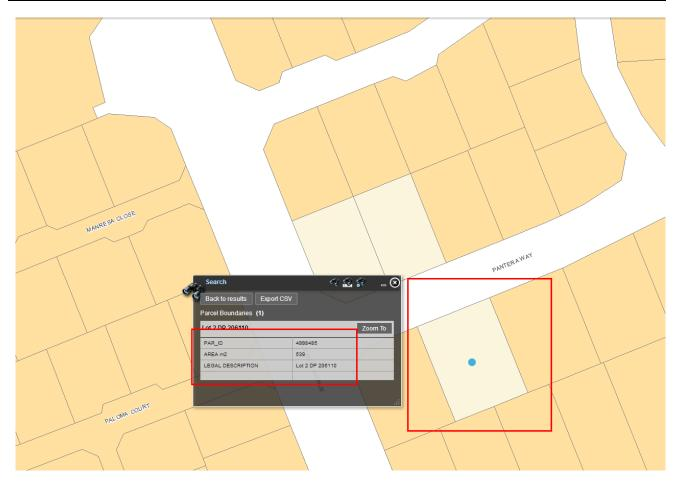


Rule or Section of Unitary Plan	MAPS – Zone
Subject Site (if applicable)	14 Settlement Road, Papakura
Legal Description (if applicable)	Pt Allotment 136 SECT 11 VILL OF Papakura
Description of change	Rezone to Mixed Housing Urban zone



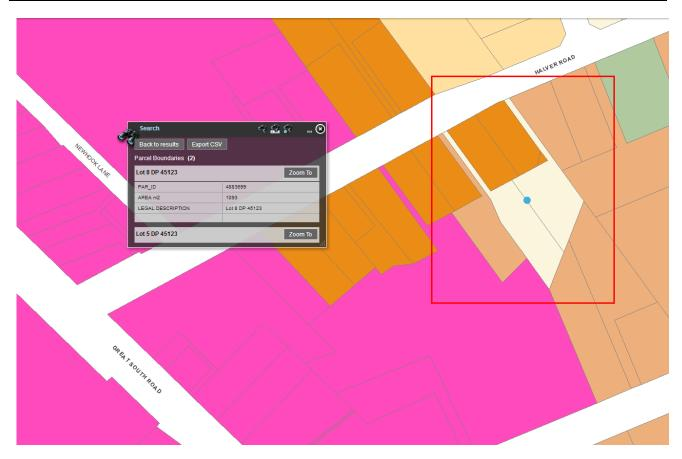


Rule or Section of Unitary Plan	MAPS – Zone
Subject Site (if applicable)	22 Pantera Way, Manurewa
Legal Description (if applicable)	Lot 2 DP 206110
Description of change	Rezone to Mixed Housing Suburban zone



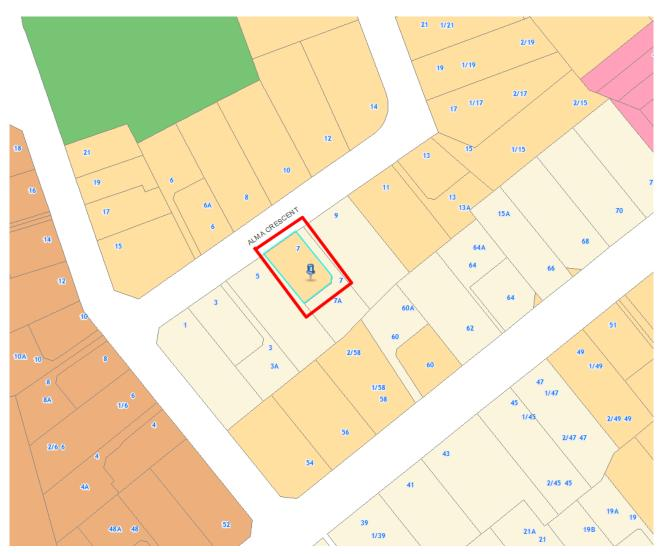


Rule or Section of Unitary Plan	MAPS – Zone
Subject Site (if	25 Halver Road, Manurewa
applicable)	31 Halver Road, Manurewa
Legal Description (if	Lot 5 DP 45123 (25)
applicable)	Lot 8 DP 45123 (31)
Description of change	Rezone to Mixed Housing Urban zone



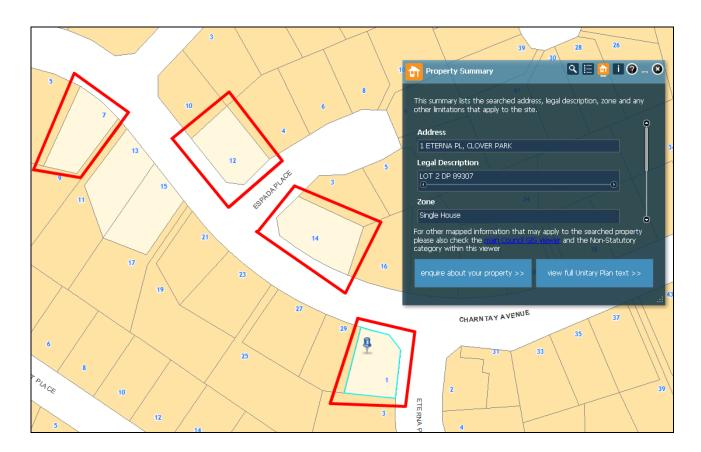


Rule or Section of Unitary Plan	MAPS – Zone
Subject Site (if applicable)	7 Alma Crescent, Papakura
Legal Description (if applicable)	LOT 1 DP 322842
Description of change	Rezone to Single House zone



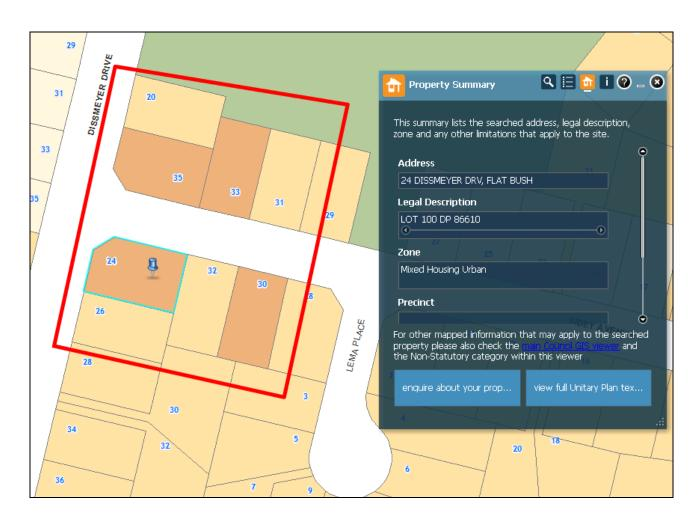


Rule or Section of Unitary Plan	MAPS – Zone
Subject Site (if applicable)	7 Charntay Avenue, Clover Park 12 Charntay Avenue, Clover Park 14 Charntay Avenue, Clover Park 1 Eterna Place
Legal Description (if applicable)	LOT 289 DP 78982 LOT 357 DP 78982 LOT 348 DP 78982 LOT 2 DP 89307
Description of change	Rezone to Mixed House Suburban zone



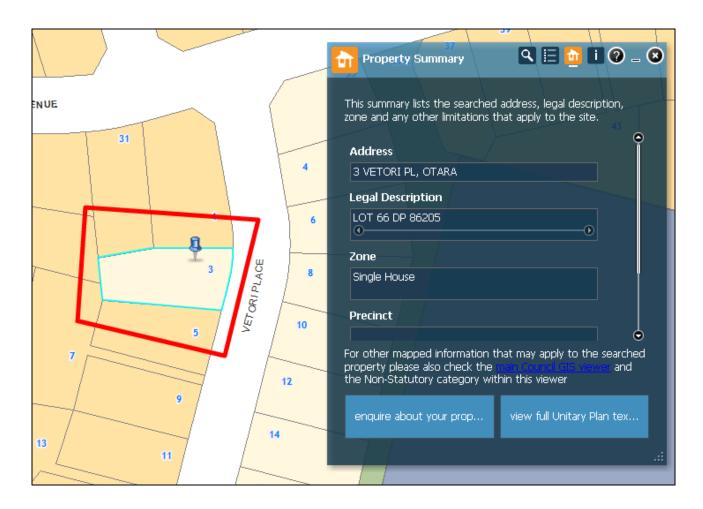


Rule or Section of Unitary Plan	MAPS – Zone
Subject Site (if	30 Sidey Avenue, Flat Bush
applicable)	33 Sidey Avenue, Flat Bush
	35 Sidey Avenue, Flat Bush
	24 Dissmeyer Drive, Flat Bush
Legal Description (if	LOT 189 DP 86610 (30)
applicable)	LOT 152 DP 86447 (33)
· ·	LOT 99 DP 86447 (35)
	LOT 100 DP 86610 (24)
Description of change	Rezone to Mixed House Suburban zone



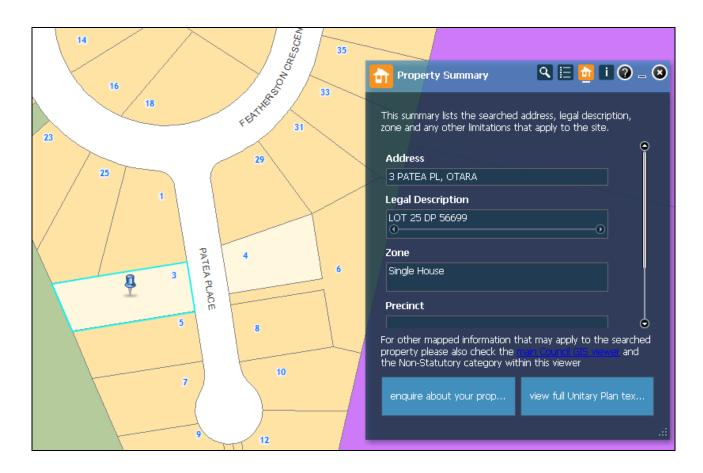


Rule or Section of Unitary Plan	MAPS – Zone
Subject Site (if applicable)	3 Vetori Pace, Otara
Legal Description (if applicable)	LOT 66 DP 86205
Description of change	Rezone to Mixed House Suburban zone





Rule or Section of Unitary Plan	MAPS – Zone
Subject Site (if	3 Patea Pace, Otara
applicable)	4 Patea Pace, Otara
Legal Description (if	LOT 25 DP 56699
applicable)	LOT 35 DP 56699
Description of change	Rezone to Mixed House Suburban zone
_	





Rule or Section of Unitary Plan	MAPS – Zone
Subject Site (if	15 Sandra Avenue, Otara
applicable)	58 Ferguson Road, Otara
Legal Description (if	LOT 171 DP 48892
applicable)	LOT 159 DP 48892
Description of change	Rezone to Mixed House Suburban zone



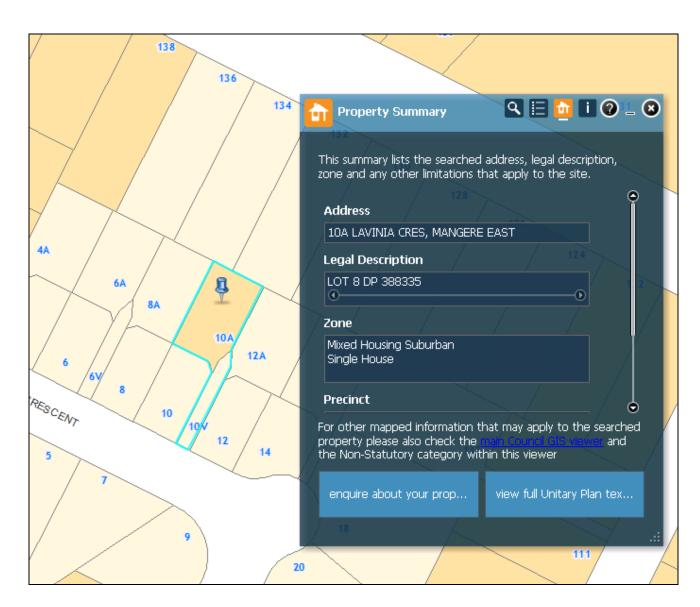


Rule or Section of Unitary Plan	MAPS – Zone
Subject Site (if	1 STAINTON PL, OTARA
applicable)	36 BLAMPIED RD, OTARA
	38 BLAMPIED RD, OTARA
Legal Description (if	LOT 238 DP 48768
applicable)	LOT 243 DP 48768
	LOT 244 DP 48768
Description of change	Rezone to Mixed House Suburban zone



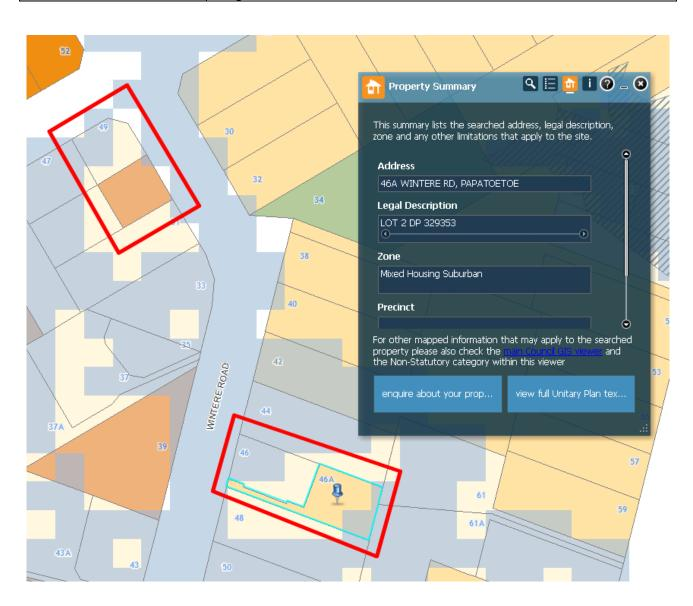


Rule or Section of Unitary Plan	MAPS – Zone
Subject Site (if applicable)	10A LAVINIA CRES, MANGERE EAST
Legal Description (if applicable)	LOT 8 DP 388335
Description of change	Rezone to Single House zone





Rule or Section of Unitary Plan	MAPS – Zone
Subject Site (if	49 HOTEO AVE, PAPATOETOE
applicable)	46A WINTERE RD, PAPATOETOE
,	,
Legal Description (if	PT LOT 40 DP 21446 & PT LOT 41 DP 21446
applicable)	LOT 2 DP 329353
Description of change	Rezone 49 HOTEO AVE, PAPATOETOE (PT LOT 40 DP 21446 & PT
	LOT 41 DP 21446) to Mixed Housing Urban zone
	Rezone 46A WINTERE RD, PAPATOETOE (LOT 2 DP 329353) to
	Single House zone



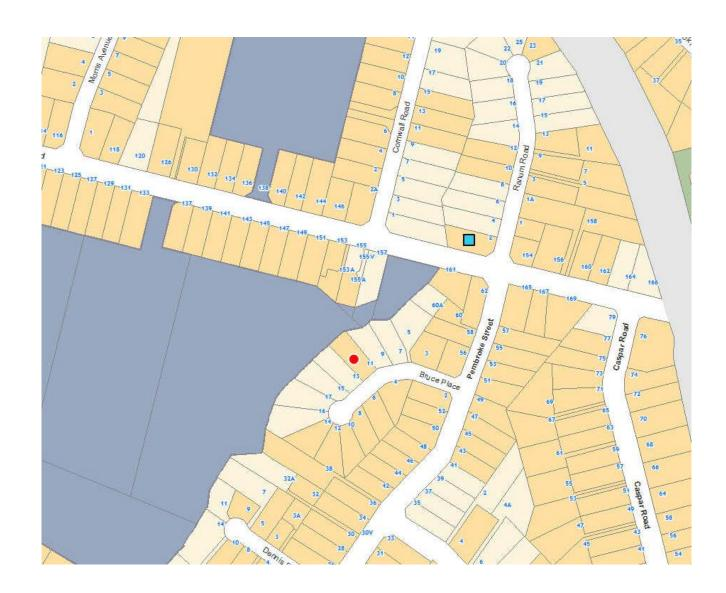


Rule or Section of Unitary Plan	MAPS – Zone
Subject Site (if applicable)	40 ALLENBY RD, PAPATOETOE
Legal Description (if applicable)	LOT 4 DP 41692
Description of change	Rezone to Mixed Housing Suburban zone



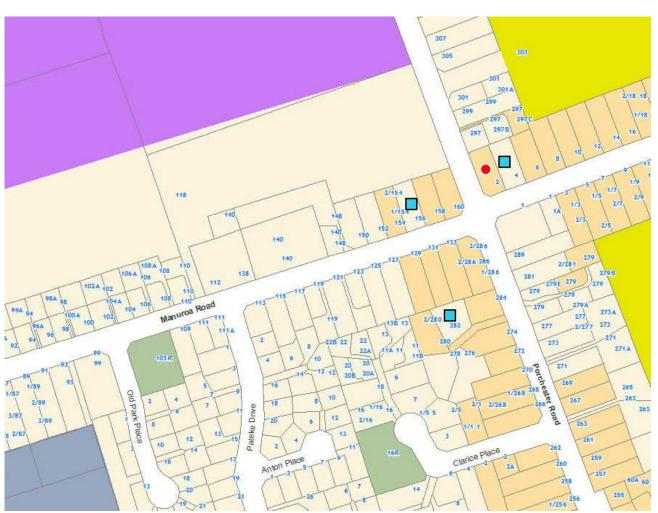


Rule or Section of Unitary Plan	MAPS – Zone
Subject Site (if	79 CASPAR RD, PAPATOETOE
applicable)	11 BRUCE PL, PAPATOETOE
Legal Description (if	LOT 44 DP 46960 (79 Caspar)
applicable)	LOT 22 DP 48403 (11 Bruce)
Description of change	Rezone 79 CASPAR RD, PAPATOETOE (LOT 44 DP 46960) to Mixed Housing Suburban zone
	Rezone 11 BRUCE PL, PAPATOETOE (LOT 22 DP 48403) to Single House zone



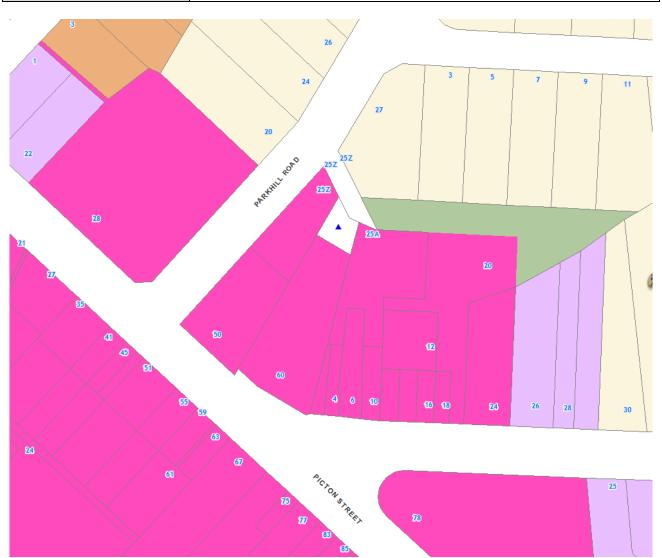


Rule or Section of Unitary Plan	MAPS – Zone
Subject Site (if	2 Berwyn Avenue, Takanini
applicable)	4 Berwyn Avenue, Takanini
	282 Porchester Road, Takanini
	156 Manuroa Road, Takanini
Legal Description (if	LOT 1 D P 45283 (2 Berwyn)
applicable)	LOT 2 D P 45283 (4 Berwyn)
	LOT 1 DP 145939-1/5 SH IN LOT 29 DP 136926 (282 Porchester Rd)
	LOT 4 DP 55975 (156 Manuroa)
Description of change	Rezone 4 Berwyn Avenue, Takanini, 282 Porchester Road, Takanini & 156 Manuroa Road, Takanini (LOT 2 D P 45283, LOT 1 DP 145939-1/5 SH IN LOT 29 DP 136926 & LOT 4 DP 55975) to Mixed Housing Suburban zone
	Rezone 2 Berwyn Avenue, Takanini (LOT 1 D P 45283) to Single House zone



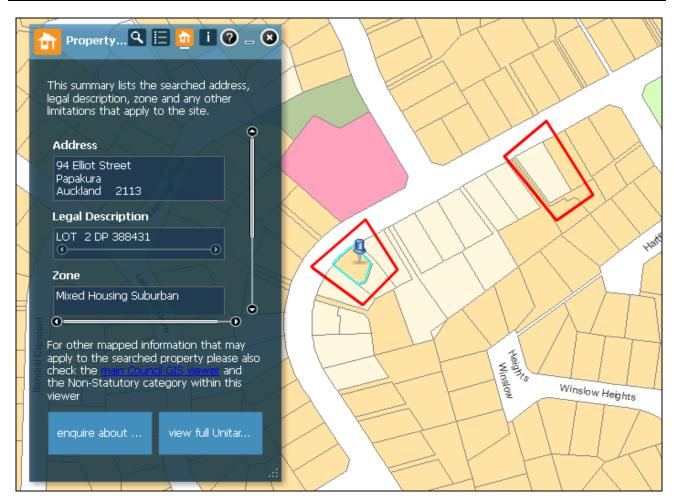


Rule or Section of Unitary Plan	MAPS – Zone
Subject Site (if applicable)	Near 25Z Parkhill Road
Legal Description (if applicable)	SEC 1 SO 330398
Description of change	Rezone to Town Centre zone



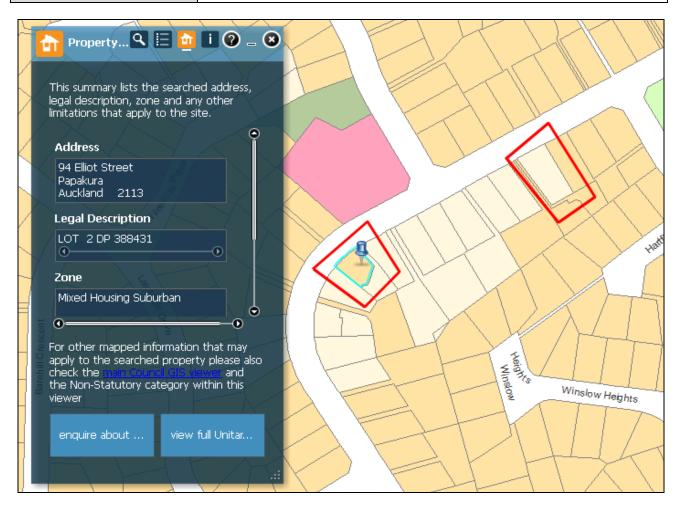


Rule or Section of Unitary Plan	MAPS – Zone
Subject Site (if	94 Elliot Street, Papakura
applicable)	70 Elliot Street, Papakura
Legal Description (if	LOT 2 DP 388431 (94 Elliot St)
applicable)	LOT 84 DP 61117 (70 Elliot St)
Description of change	Rezone to Single House zone
_	



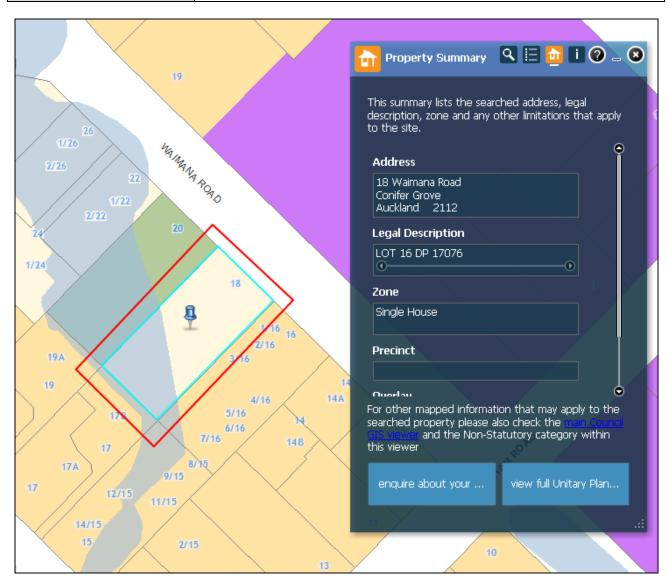


Rule or Section of Unitary Plan	MAPS – Zone
Subject Site (if	120 Porchester Road, Takanini
applicable)	130 Porchester Road, Takanini
Legal Description (if	LOT 5 D P 46991
applicable)	LOT 1 DP 174572-INT IN ELEC TELEPHONE & SEWER ESMTS
Description of change	Rezone to Mixed Housing Urban zone



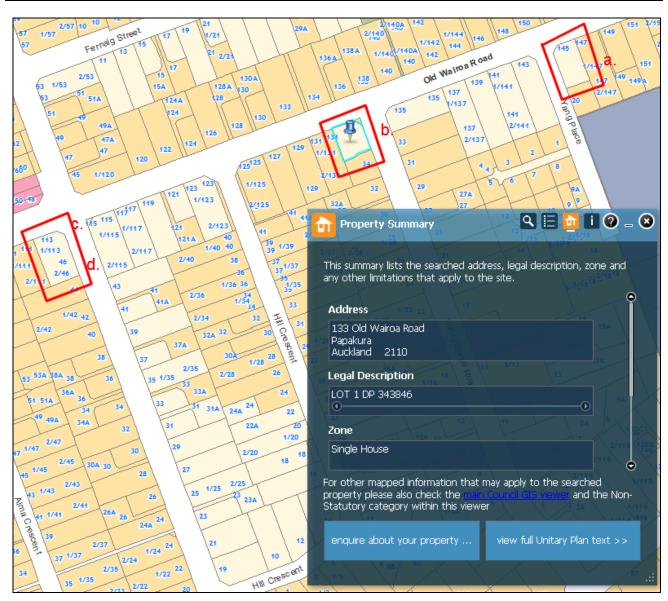


Rule or Section of Unitary Plan	MAPS – Zone
Subject Site (if applicable)	18 Waimana Road, Conifer Grove
Legal Description (if applicable)	LOT 16 DP 17076
Description of change	Rezone to Mixed Housing Suburban zone





Rule or Section of Unitary Plan	MAPS – Zone
Subject Site (if	a. 145 Old Wairoa Road, Papakura
applicable)	b. 133 Old Wairoa Road, Papakura
	c. 1/113 Old Wairoa Road, Papakura
	d. 2/46 Grove Road, Papakura
	·
Legal Description (if	a. LOT 1 DP 203425 - SUBJ TO & INT IN ESMTS
applicable)	b. LOT 1 DP 343846
	c. FLAT 1 DP 200784, Lot 9 DP 40034
	d. FLAT 2 DP 100549, Lot 9 DP 40034
Description of change	Rezone to Mixed Housing Suburban zone



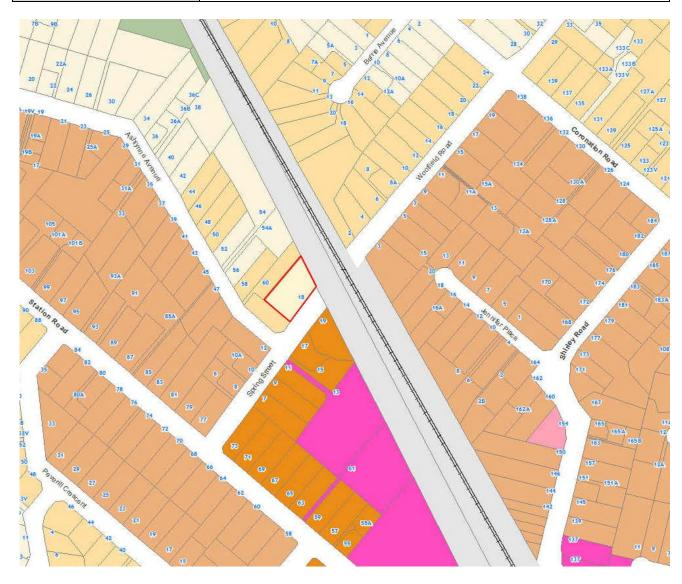


Rule or Section of Unitary Plan	MAPS – Zone
Subject Site (if applicable)	62 HILLSIDE RD, PAPATOETOE
Legal Description (if applicable)	LOT 3 DP 196609
Description of change	Rezone to Mixed Housing Suburban zone





Rule or Section of Unitary Plan	MAPS – Zone
Subject Site (if applicable)	18 SPRING ST, PAPATOETOE
Legal Description (if applicable)	LOT 1 DP 52310
Description of change	Rezone to Mixed Housing Suburban zone





Rule or Section of Unitary Plan	MAPS – Zone
Subject Site (if	a. 3 Harper Street, Papakura
applicable)	b. 96 Settlement Road, Papakura
	c. 99 Settlement Road, Papakura
Legal Description (if	a. LOT 1 DP 57330
applicable)	b. LOT 1 DP 89627
	c. LOT 17 DP 180897
Description of change	Rezone 96 Settlement Road & 99 Settlement Road, Papakura (LOT 1
	DP 89627 & LOT 17 DP 180897) to Mixed Housing Suburban zone
	Rezone 3 Harper Street, Papakura (LOT 1 DP 57330) to Single
	House zone





Rule or Section of Unitary Plan	MAPS – Zone
Subject Site (if applicable)	39, 41, 43, 47, 53, 55 & 61 Greenhaven Avenue, Papakura
Legal Description (if	LOT 22 DP 59565 (39)
applicable)	LOT 21 DP 59565 (41)
	LOT 20 DP 59565 (43)
	LOT 11 DP 59564 (47)
	LOT 8 DP 59564 (53)
	LOT 7 DP 59564 (55)
	LOT 4 DP 59564 (61)
Description of change	Rezone to Mixed Housing Suburban zone



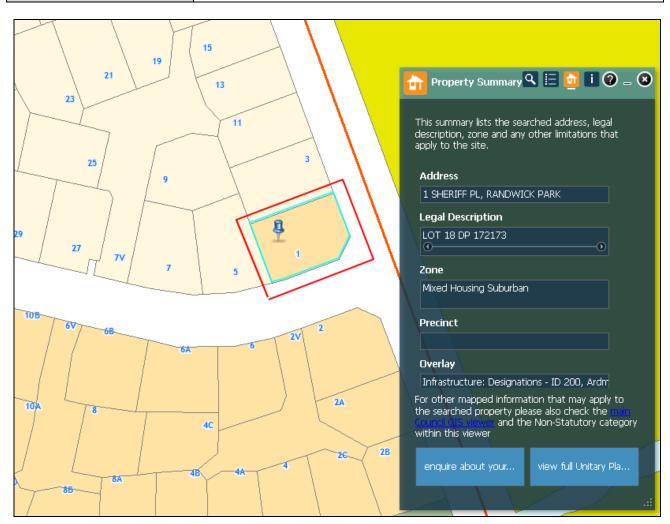


MAPS – Zone
24-30 Settlement Road, Papakura18 Alexander Street, Papakura
Lot 2 DP 108939 2180m2 LOT 1 DP 212258
Rezone 24-30 Settlement Road, Papakura (Lot 2 DP 108939) to Mixed Housing Suburban zone Rezone 18 Alexander Street, Papakura (LOT 1 DP 212258) to Mixed Housing Urban zone





Rule or Section of Unitary Plan	MAPS – Zone
Subject Site (if	12 SHERIFF PL, RANDWICK PARK
applicable)	
Legal Description (if	LOT 37 DP 178435
applicable)	
Description of change	Rezone to Mixed Housing Suburban zone





Rule or Section of Unitary Plan	MAPS – Zone
Subject Site (if applicable)	69 Palmers Rd, Clendon Park
Legal Description (if applicable)	LOT 13 DP 106366
Description of change	Rezone to Single House zone



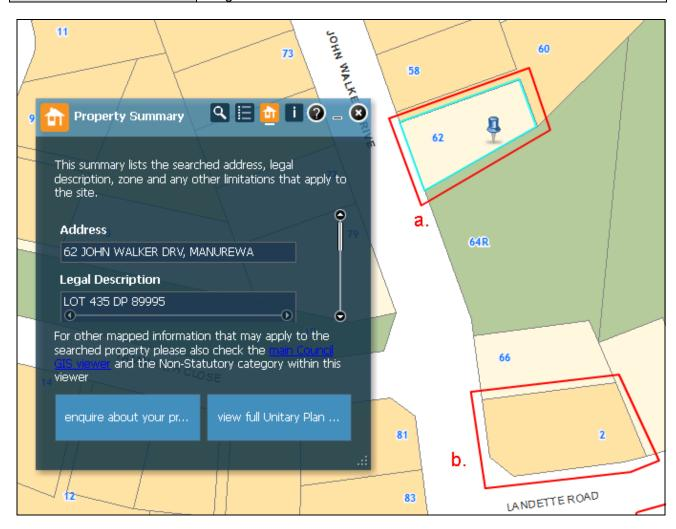


Rule or Section of Unitary Plan	MAPS – Zone
Subject Site (if	50 COXHEAD RD, MANUREWA
applicable)	
Legal Description (if	LOT 2 DP 43369
applicable)	
Description of change	Rezone to Single House zone





Rule or Section of Unitary Plan	MAPS – Zone
Subject Site (if	a. 62 JOHN WALKER DRV, MANUREWA
applicable)	b. 2 LANDETTE RD, MANUREWA
Legal Description (if	a. LOT 435 DP 89995
applicable)	b. LOT 437 DP 89996
Description of change	Rezone 62 JOHN WALKER DRV, MANUREWA (LOT 435 DP 89995) to Mixed Housing Suburban zone
	Rezone 2 LANDETTE RD, MANUREWA (LOT 437 DP 89996) to Single House zone





Rule or Section of Unitary Plan	MAPS – Zone
Subject Site (if applicable)	25 CARTER PL, MANUREWA 1/1 & 2/1 CARTER PL, MANUREWA 24 SHARLAND AVE, MANUREWA
Legal Description (if applicable)	LOT 347 DP 80351 FLAT 1 DP 84699 & FLAT 2 DP 84699 LOT 64 DP 80353
Description of change	Rezone to Mixed Housing Suburban zone





Rule or Section of Unitary Plan	MAPS – Zone
Subject Site (if	40 Riverhills Avenue, Pakuranga Heights
applicable)	
Legal Description (if	Lot 2 DP 209508
applicable)	
Description of change	Rezone to Mixed Housing Urban zone



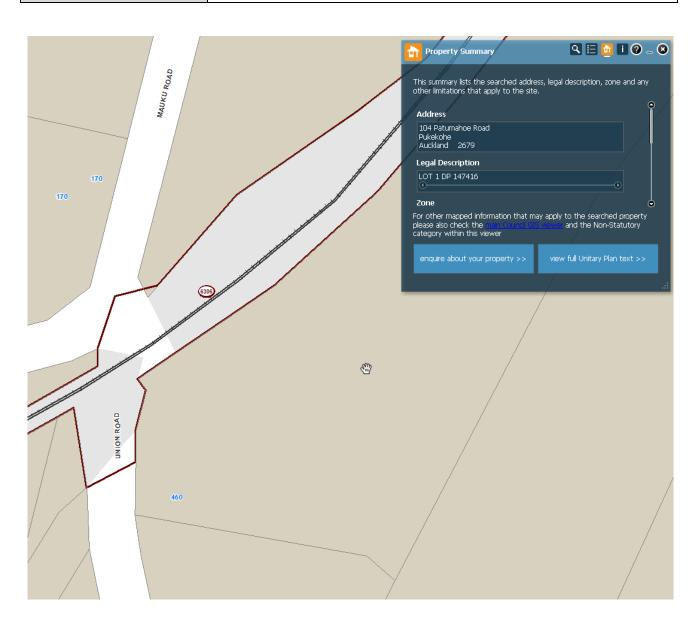


Rule or Section of Unitary Plan	MAPS – Zone
Subject Site (if	282 MAHIA RD, WEYMOUTH
applicable)	283R MAHIA RD, MANUREWA
Legal Description (if	LOT 1 DP 377524 (282)
applicable)	LOT 401 DP 208190 (283R)
Description of change	Rezone to Single House zone





Rule or Section of Unitary Plan	MAPS - Designation
Subject Site (if applicable)	Union Road, Pukekohe (Adjacent to 460 Union Road)
	Designation ID 6306 (Mission Bush Railway Line)
Legal Description (if applicable)	
Changes required to be made	Rezone Road zone to Strategic Transport Corridor zone where designation 6306 crosses Union Road





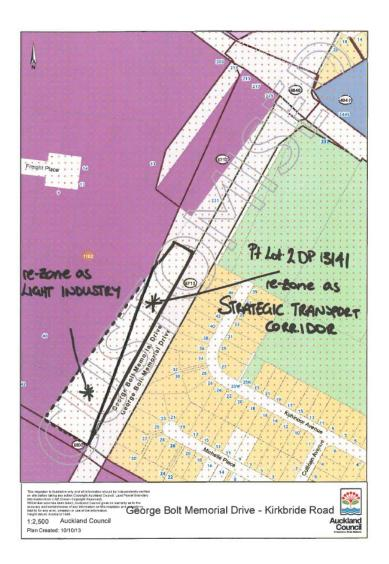
Rule or Section of Unitary Plan	MAPS - Designation
Subject Site (if applicable)	Bassett Road, Pukekohe (Adjacent to 67 Bassett Road) Pilgrim Road, Pukekohe (Adjacent to 116 Pilgrim Road)
	Designation ID 6306 (Mission Bush Railway Line)
Changes required to be made	Rezone Road zone to Strategic Transport Corridor zone where designation 6306 crosses Bassett Road Rezone Road zone to Strategic Transport Corridor zone where
	designation 6306 crosses Pilgrim Road





Rule or Section of Unitary Plan	MAPS - Designation
Subject Site (if applicable)	219 Kirkbride Rd (Adjacent to 40 RICHARD PEARSE DRV, MANGERE)
	Designation ID 6712 (State Highway 20A)
Legal Description (if applicable)	Pt Lot 2 DP 13141
Changes required to be made	Rezone area under Designation to Strategic Transport Corridor
	Rezone area outside of Designation to Light Industrial








Rule or Section of Unitary Plan	MAPS - Designation
Subject Site (if applicable)	Beatty Avenue, Manurewa (Adjacent to 20 BEATTY AVE)
	Designation ID 6302 (North Island Main Trunk Railway Line)
Legal Description (if applicable)	
Changes required to be made	Rezone adjacent areas to Light industry





Rule or Section of Unitary Plan	MAPS - Designation
Subject Site (if applicable)	Clevedon Road, Papakura (Adjacent to 3 Ron Keat Drive Papakura)
	Designation ID 6302 (North Island Main Trunk Railway Line)
Legal Description (if applicable)	
Changes required to be made	Rezone Road zone to Strategic Transport Corridor zone where designation 6302 crosses Clevedon Road





Rule or Section of Unitary Plan	MAPS - Designation
Subject Site (if applicable)	Onslow Road, Papakura (Adjacent to 2/49 Ron Keat Drive) Designation ID 6302 (North Island Main Trunk Railway Line)
Legal Description (if applicable)	Designation 12 0002 (North Island Wall Trunk Railway Ellic)
Changes required to be made	Rezone Road zone to Strategic Transport Corridor zone where designation 6302 crosses Onslow Road





Rule or Section of Unitary Plan	MAPS - Designation
Subject Site (if applicable)	Waihoehoe Road, Drury (Adjacent to 18 Waihoehoe Road) Designation ID 6302 (North Island Main Trunk Railway Line)
Legal Description (if applicable)	
Changes required to be made	Rezone Road zone to Strategic Transport Corridor zone where designation 6302 crosses Waihoehoe Road





Rule or Section of Unitary Plan	MAPS – Rural Urban Boundary
Subject Site (if applicable)	16 KINMONT RISE, HOWICK
Legal Description (if applicable)	LOT 6 DP 366946
Changes required to be made	Re-align Rural Urban Boundary with Property and zone boundary





Rule or Section of Unitary Plan	MAPS – Rural Urban Boundary
Subject Site (if applicable)	109 POINT VIEW DRV, EAST TAMAKI HEIGHTS
Legal Description (if applicable)	LOT 2 DP 319801
Changes required to be made	Re-align Rural Urban Boundary with Property and zone boundary





Rule or Section of Unitary Plan	MAPS – Rural Urban Boundary
Subject Site (if applicable)	109 ADAMSON RD, FLAT BUSH (and adjacent parcels)
Legal Description (if applicable)	LOT 600 DP 458456
Changes required to be made	Re-align Rural Urban Boundary with Property and zone boundary





Rule or Section of Unitary Plan	MAPS – Rural Urban Boundary
Subject Site (if applicable)	245A HILL RD, THE GARDENS
Legal Description (if applicable)	LOT 3 DP 133378
Changes required to be made	Re-align Rural Urban Boundary with Property and Countryside Living zone boundary





Rule or Section of Unitary Plan	MAPS – Rural Urban Boundary
Subject Site (if applicable)	142 REDOUBT RD, MANUKAU CENTRAL
Legal Description (if applicable)	LOT 29 DP 410485
Changes required to be made	Re-align Rural Urban Boundary with Property boundaries



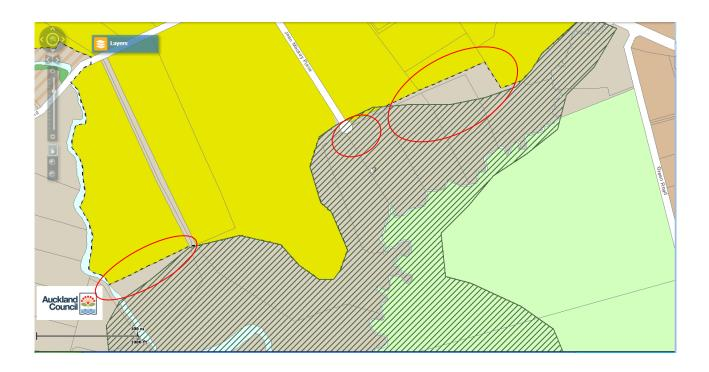


Rule or Section of Unitary Plan	MAPS – Rural Urban Boundary
Subject Site (if applicable)	243 HILL RD, THE GARDENS
Legal Description (if applicable)	LOT 2 DP 190221
Changes required to be made	Re-align Rural Urban Boundary with Property boundaries and exclude Countryside living as this is a rural zone and should not be within the RUB area.



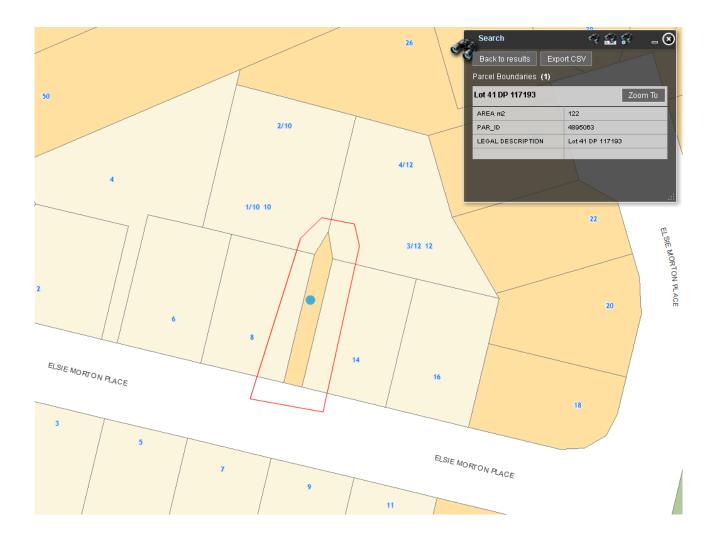


Rule or Section of Unitary Plan	MAPS – Rural Urban Boundary
Subject Site (if	81, 109 and 115 Blackbridge Road, Dairy Flat
applicable)	61, 63, 65 Jean Mackay Place,
Legal Description (if	Lot 4 DP 147133
applicable)	
Changes required to be	Re-align Rural Urban Boundary with outstanding natural landscape
made	overlay.



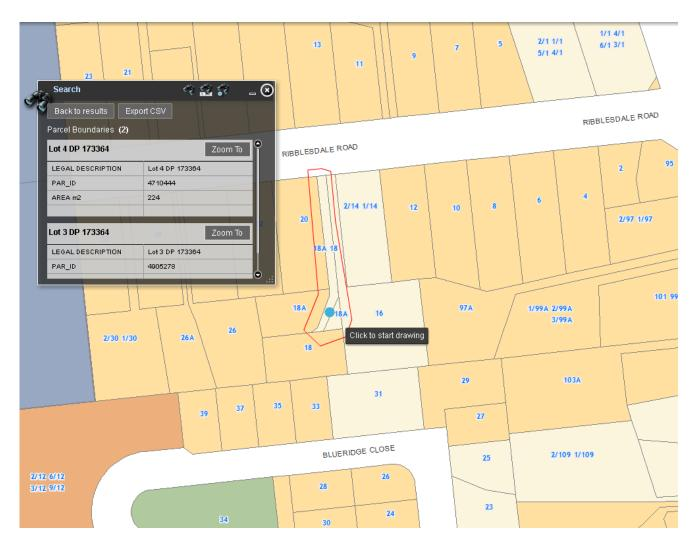


Rule or Section of Unitary Plan	MAPS - ZONE
Subject Site (if applicable)	ROW to 10 &12 Elsie Morton Pl
Legal Description (if applicable)	Lot 41 DP 117193
Changes required to be made	Rezone ROW to Single House zone



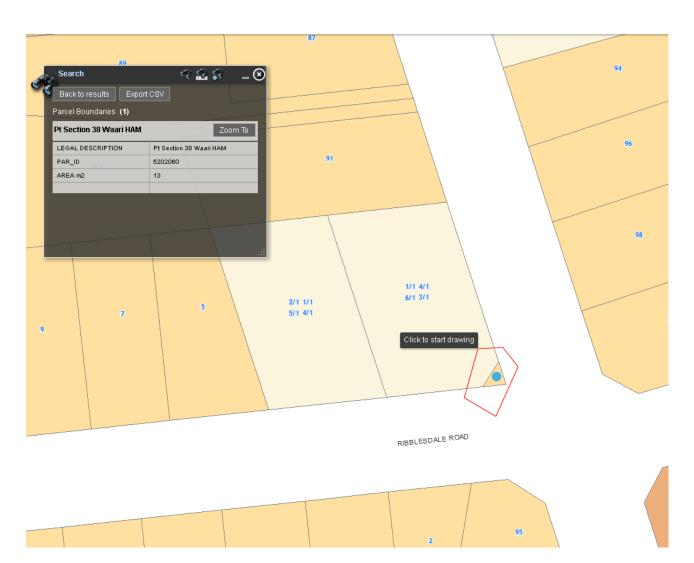


Rule or Section of Unitary Plan	MAPS - ZONE
Subject Site (if	ROW to 18A & 18 Ribblesdale Rd
applicable)	
Legal Description (if	Lot 3 & 4 DP 173364
applicable)	
Changes required to be	Rezone ROW to mixed house to reflect zoning of rest of property
made	



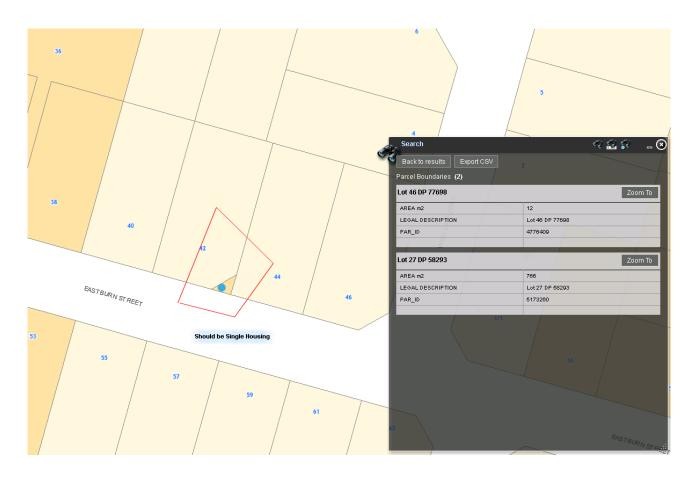


Rule or Section of Unitary Plan	MAPS - ZONE
Subject Site (if applicable)	1 Ribblesdale Rd
Legal Description (if applicable)	Pt Section 38 Waari HAM
Changes required to be made	Rezone small corner parcel single house to match rest of property



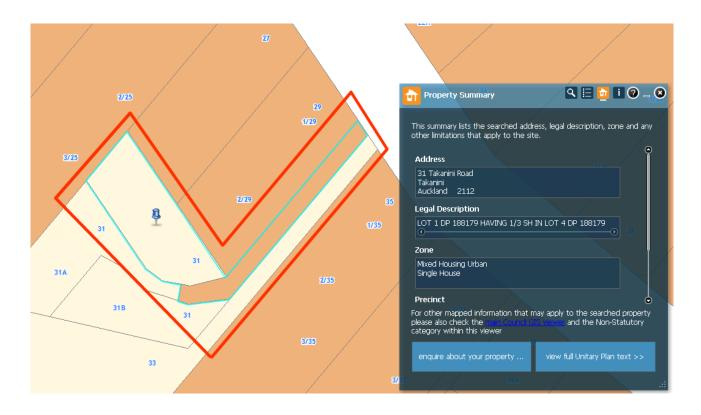


Rule or Section of Unitary Plan	MAPS - ZONE
Subject Site (if	42 Eastburn Street, Papakura
applicable)	
Legal Description (if	Lot 46 DP 77698
applicable)	
Changes required to be	Rezone small corner parcel to Single House zone to match the rest of
made	the property



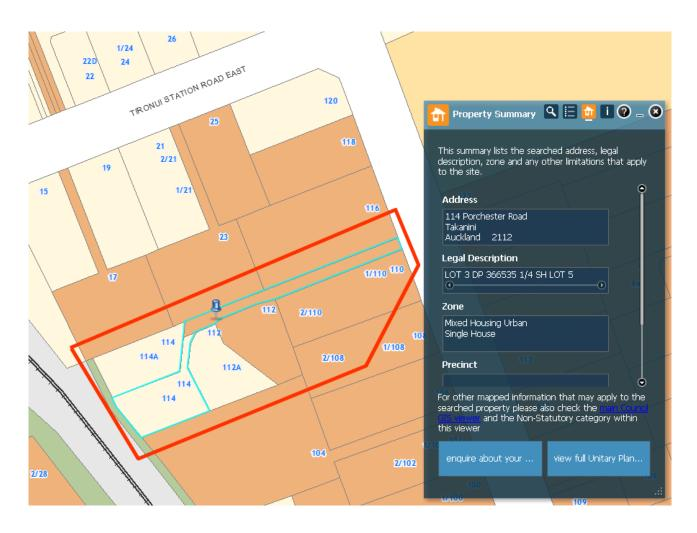


Rule or Section of Unitary Plan	MAPS - ZONE
Subject Site (if applicable)	31 Takanini Road, Takanini
Legal Description (if applicable)	LOT 1 DP 188179 HAVING 1/3 SH IN LOT 4 DP 188179
Changes required to be made	Rezone the driveway to Single House zone



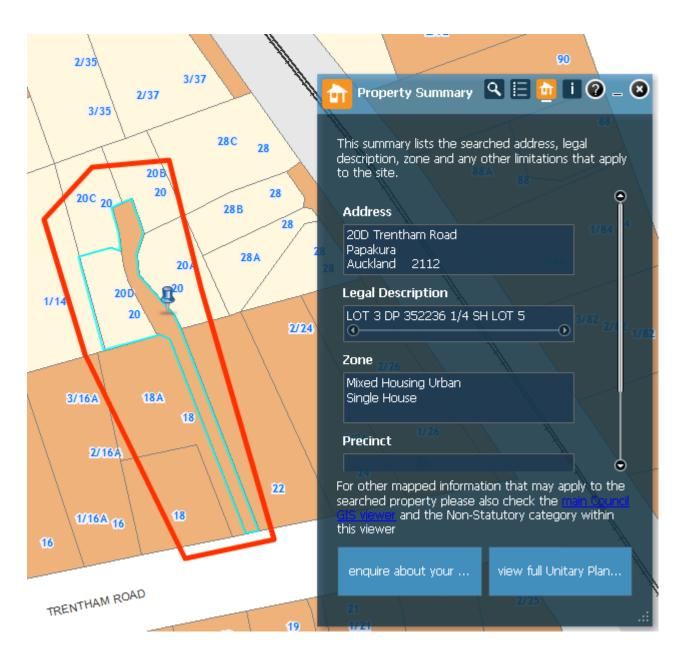


Rule or Section of Unitary Plan	MAPS - ZONE
Subject Site (if applicable)	114 Porchester Road, Takanini
Legal Description (if applicable)	LOT 3 DP 366535 1/4 SH LOT 5
Changes required to be made	Rezone driveway to Single House zone





Rule or Section of Unitary Plan	MAPS - ZONE
Subject Site (if applicable)	20D Trentham Road, Papakura
Legal Description (if applicable)	LOT 3 DP 352236 1/4 SH LOT 5
Changes required to be made	Rezone driveway to Single House zone





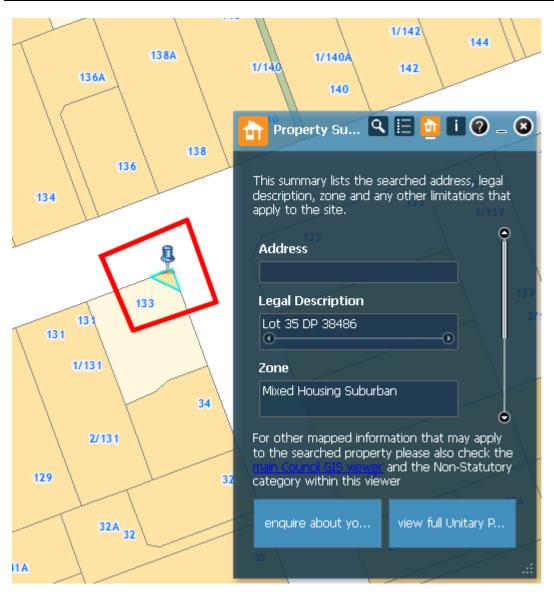
Rule or Section of Unitary Plan	MAPS - ZONE
Subject Site (if	115 Old Wairoa Road, Papakura
applicable)	
Legal Description (if	Lot 34 DP 38486
applicable)	
Changes required to be	Rezone corner parcel to Single House zone
made	





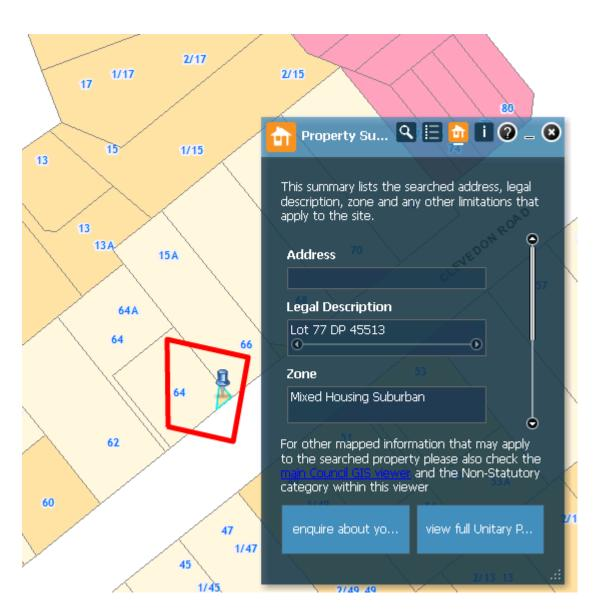
.

Rule or Section of Unitary Plan	MAPS - ZONE
Subject Site (if applicable)	133 Old Wairoa Road, Papakura
Legal Description (if applicable)	Lot 35 DP 38486
Changes required to be made	Rezone corner parcel to Single House zone



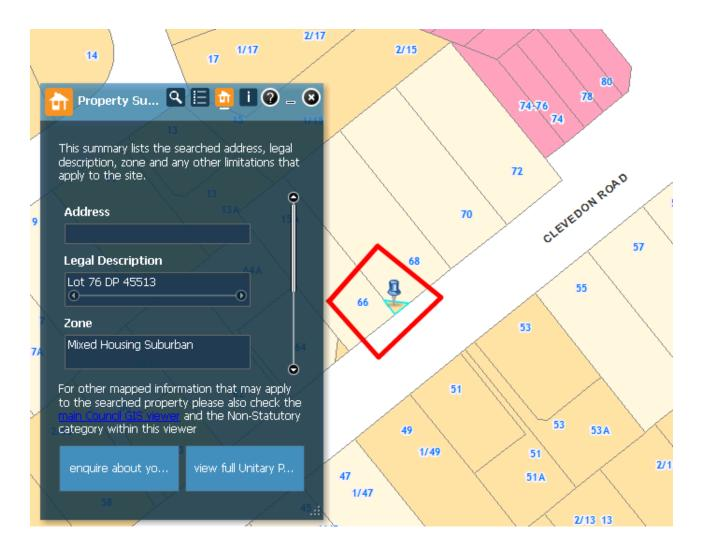


Rule or Section of Unitary Plan	MAPS - ZONE
Subject Site (if	64 Clevedon Road, Papakura
applicable)	
Legal Description (if	Lot 77 DP 45513
applicable)	
Changes required to be	Rezone corner parcel to Single House zone
made	



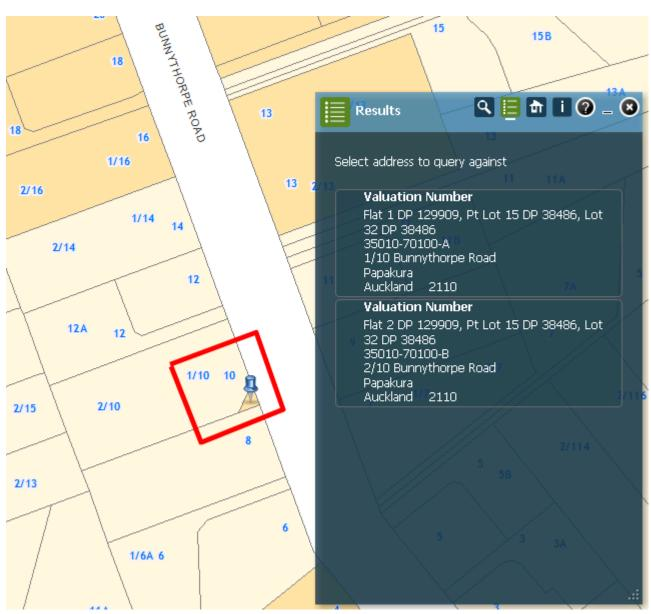


Rule or Section of Unitary Plan	MAPS - ZONE
Subject Site (if applicable)	68 Clevedon Road, Papakura
Legal Description (if applicable)	Lot 76 DP 45513
Changes required to be made	Rezone corner parcel to Single House zone



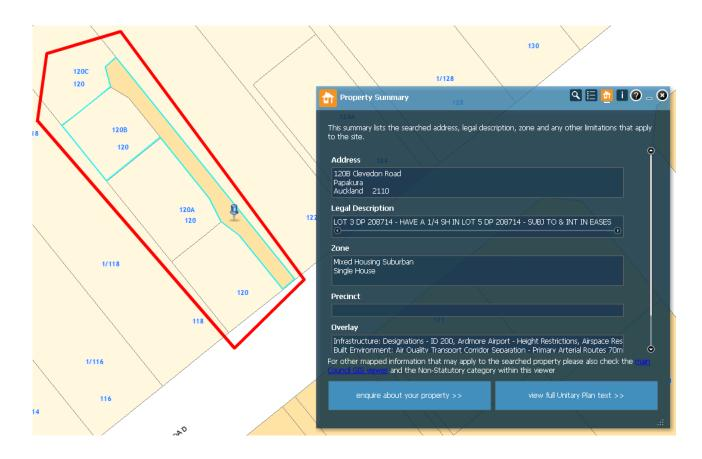


Rule or Section of Unitary Plan	MAPS - ZONE
Subject Site (if	10 Bunnythorpe Road, Papakura
applicable)	
Legal Description (if	Pt Lot 15 DP 38486
applicable)	
Changes required to be	Rezone corner parcel to Single House zone
made	•



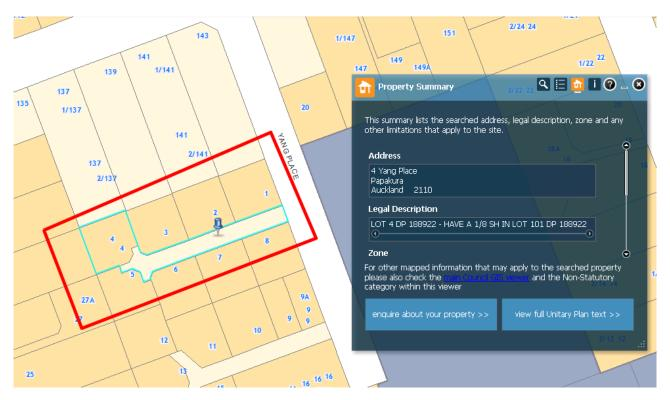


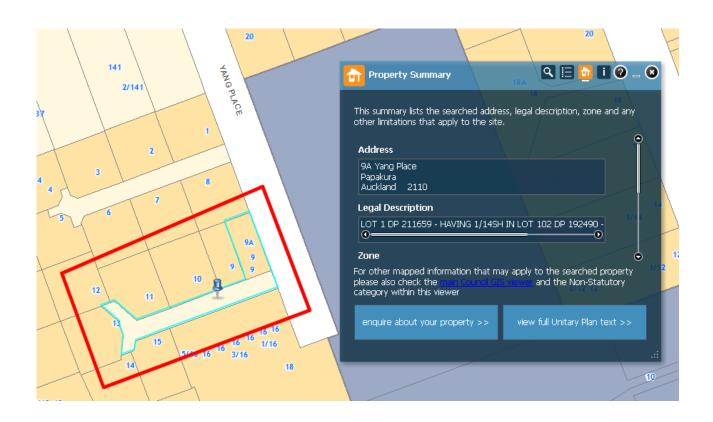
Rule or Section of Unitary Plan	MAPS - ZONE
Subject Site (if applicable)	120B Clevedon Road, Papakura
Legal Description (if applicable)	Lot 5 DP 208714
Changes required to be made	Rezone driveway to Single House zone





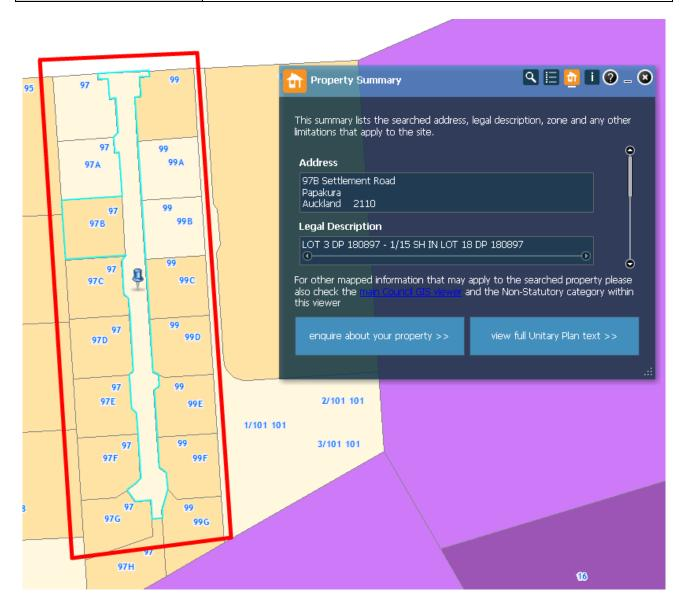
Rule or Section of Unitary Plan	MAPS - ZONE
Subject Site (if applicable)	4 Yang Place and 9A Yang Place
Legal Description (if applicable)	Lot 101 DP 188922 & Lot 102 DP 192490
Changes required to be made	Rezone driveway to Mixed Housing Suburban zone





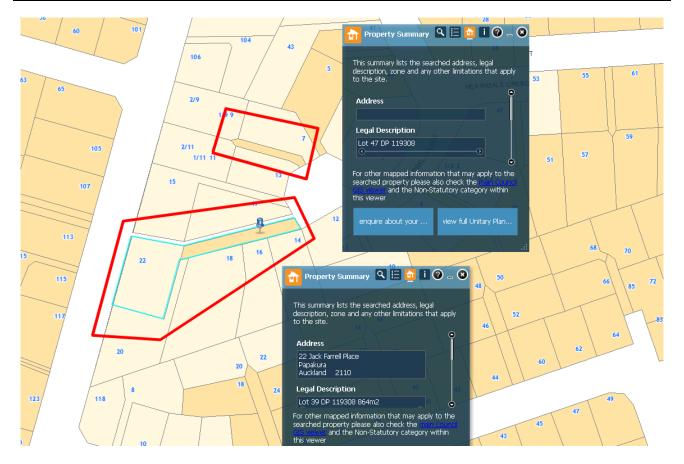


Rule or Section of Unitary Plan	MAPS - ZONE
Subject Site (if applicable)	97B Settlement Road, Papakura
Legal Description (if applicable)	Lot 18 DP 180897
Changes required to be made	Rezone driveway to Mixed Housing Suburban zone



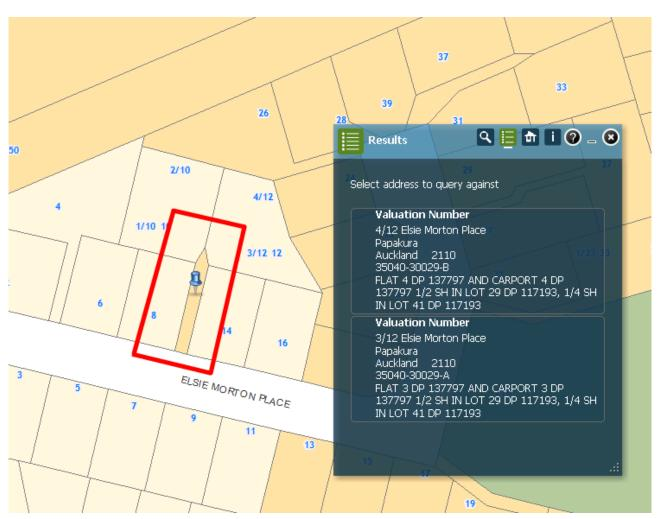


Rule or Section of Unitary Plan	MAPS - ZONE
Subject Site (if applicable)	9, 11 & 22 Jack Farrell Place, Papakura
Legal Description (if applicable)	Lot 47 DP 119308, Lot 40 DP 119308
Changes required to be made	Rezone driveways to Single House zone



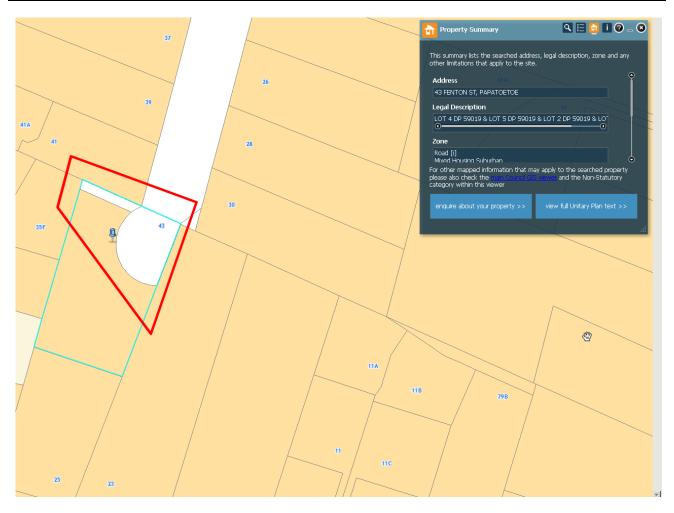


Rule or Section of Unitary Plan	MAPS - ZONE
Subject Site (if	10 & 12 Elsie Morton Place, Papakura
applicable)	
Legal Description (if	Lot 41 DP 117193
applicable)	
Changes required to be	Rezone driveway to Single House zone
made	· · · ·



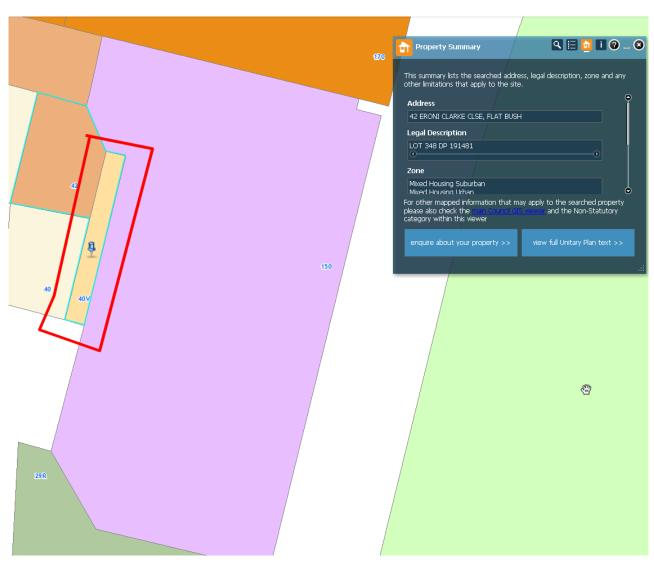


Rule or Section of Unitary Plan	MAPS - ZONE
Subject Site (if	43 FENTON ST, PAPATOETOE
applicable)	
Legal Description (if	Lot 3 DP 59019
applicable)	Lot 4 DP 59019
Changes required to be	Rezone to Mixed Housing Suburban zone
made	-



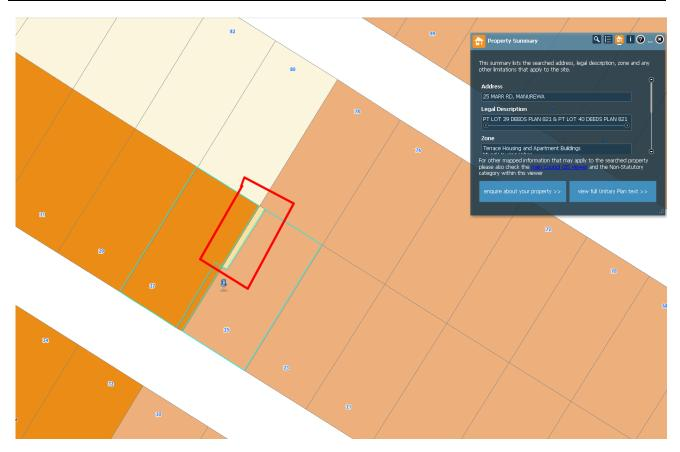


Rule or Section of Unitary Plan	MAPS - ZONE
Subject Site (if applicable)	42 Eroni Clarke Close, Flat Bush
Legal Description (if applicable)	Lot 384 DP 191481
Changes required to be made	Rezone to Mixed Housing Urban zone



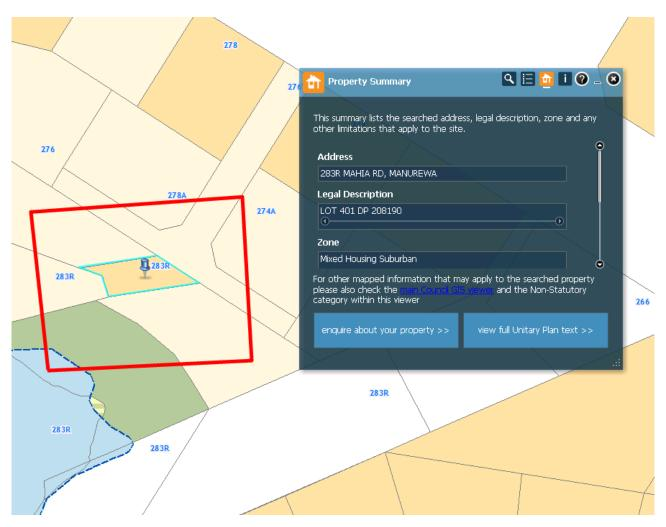


Rule or Section of Unitary Plan	MAPS - ZONE
Subject Site (if	25 MARR RD, MANUREWA
applicable)	
Legal Description (if	Pt Lot 40 DEEDS 821
applicable)	
Description of change	Rezone parcel to Mixed Housing Urban zone



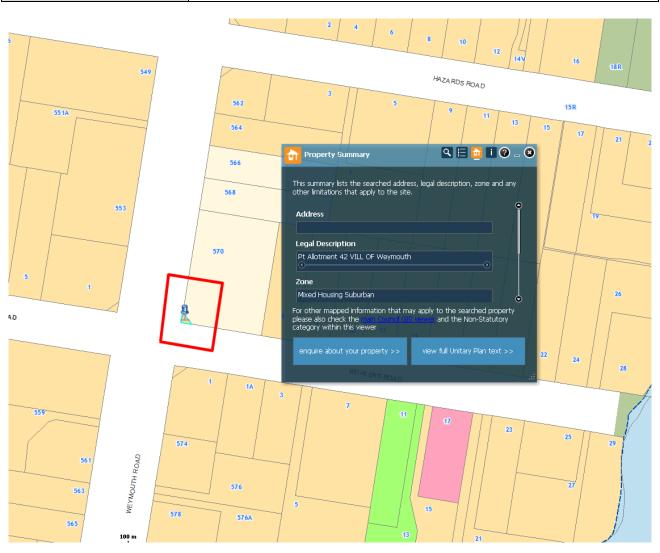


Rule or Section of Unitary Plan	MAPS - ZONE
Subject Site (if applicable)	283R Mahia Road, Manurewa
Legal Description (if applicable)	LOT 401 DP 208190
Description of change	Rezone to Single House zone



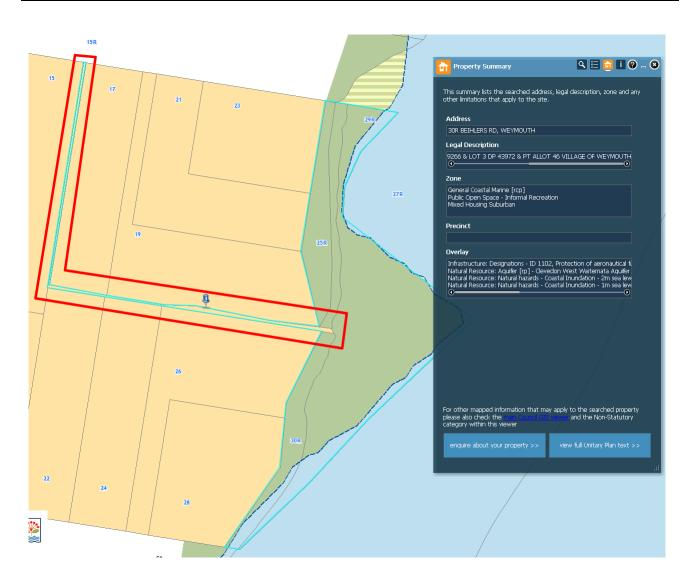


Rule or Section of Unitary Plan	MAPS - ZONE
Subject Site (if applicable)	570 Weymouth Road, Weymouth
Legal Description (if applicable)	Pt Allotment 42 VILL OF Weymouth
Description of change	Rezone corner parcel to Road zone



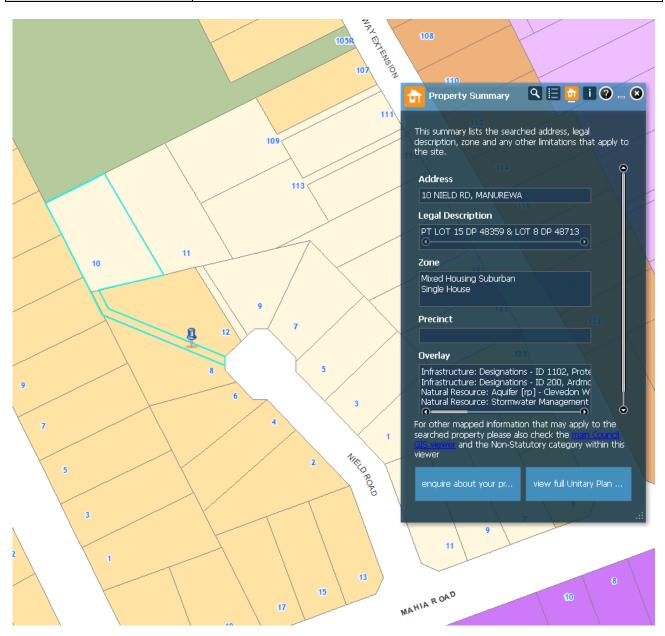


Rule or Section of Unitary Plan	MAPS - ZONE
Subject Site (if applicable)	30R Beihlers Road, Weymouth
Legal Description (if applicable)	Pt Allotment 46 VILL OF Weymouth
Changes required to be made	Rezone to Public Open Space – Informal Recreation zone





Rule or Section of Unitary Plan	MAPS - ZONE
Subject Site (if applicable)	10 Nield Road, Manurewa
Legal Description (if applicable)	Lot 8 DP 48713
Changes required to be made	Rezone to Mixed Housing Suburban zone





Subject Site (if applicable)	12 Coxhead Road
Legal Description (if applicable)	12 Coxhead Road, Manurewa Section 4 SO 325309
Description of change	Rezone corner parcel to Mixed Housing Urban zone



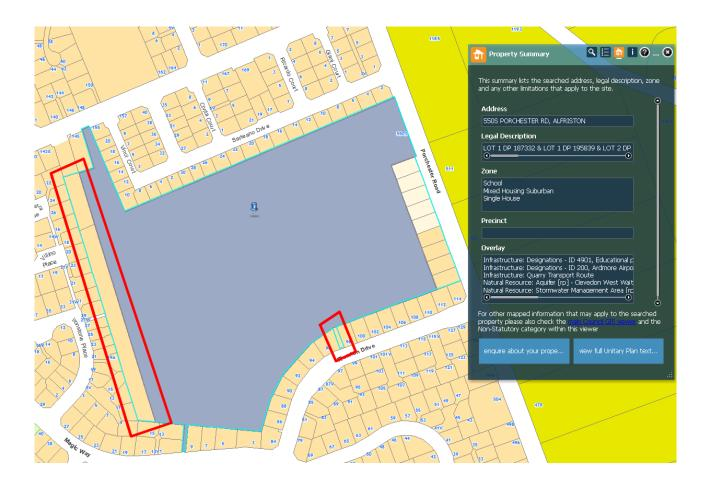


Subject Site (if applicable)	64 Thompson Terrace, Manurewa
Legal Description (if applicable)	64 Thompson Terrace, Manurewa Allotment 145 PSH of Papakura
Description of change	Rezone corner parcel to Mixed Housing Suburban zone



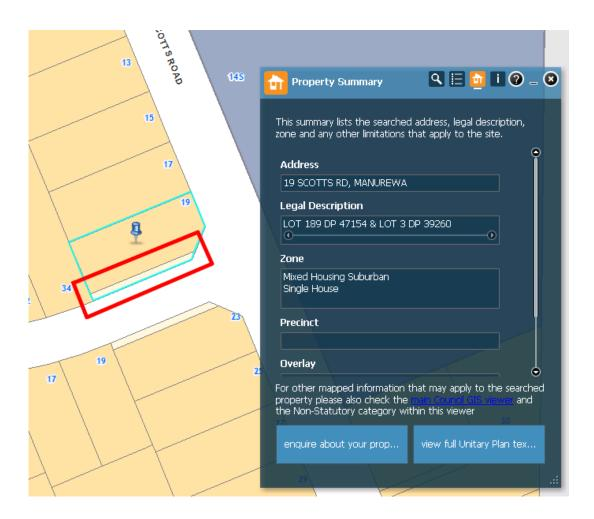


Subject Site (if applicable)	550S Porchester Road, Alfriston
Legal Description (if applicable)	LOT 1 DP 187332 & LOT 1 DP 195839 & LOT 2 DP 195839 & LOT 3 DP 195839 & LOT 4 DP 195839 & LOT 5 DP 195839 & LOT 6 DP 195839 & LOT 7 DP 195839 & LOT 8 DP 195839 & LOT 9 DP 195839 & SEC 1 SO 70459 & SEC 2 SO 70459
Description of change	Rezone two parcel (areas in red boundary) to Special Purpose - School Zone. Designation boundary to be amended.

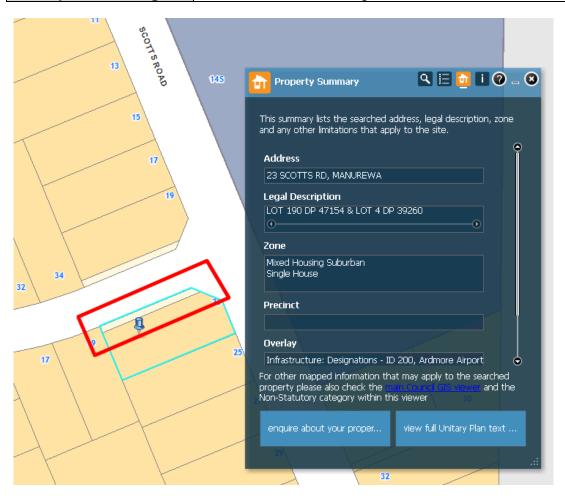




Subject Site (if	19 Scotts Road, and 23 Scotts Road, Manurewa
applicable)	
Legal Description (if	LOT 189 DP 47154 & LOT 3 DP 39260
applicable)	LOT 190 DP 47154 & LOT 4 DP 39260
Description of change	Rezone to Mixed Housing Suburban zone

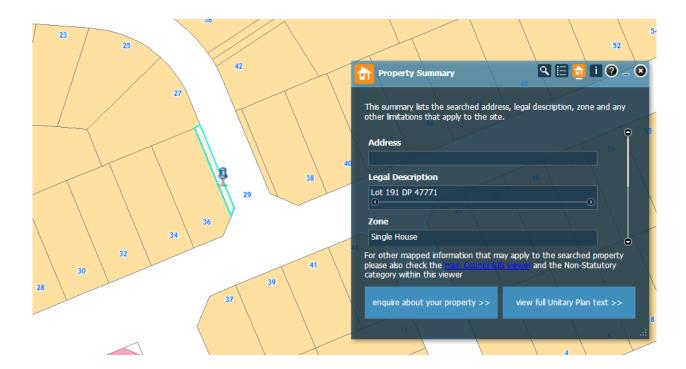


Subject Site (if	19 Scotts Road, and 23 Scotts Road, Manurewa
applicable)	
Legal Description (if	LOT 189 DP 47154 & LOT 3 DP 39260
applicable)	LOT 190 DP 47154 & LOT 4 DP 39260
Description of change	Rezone to Mixed Housing Suburban, as shown in Attachment 784



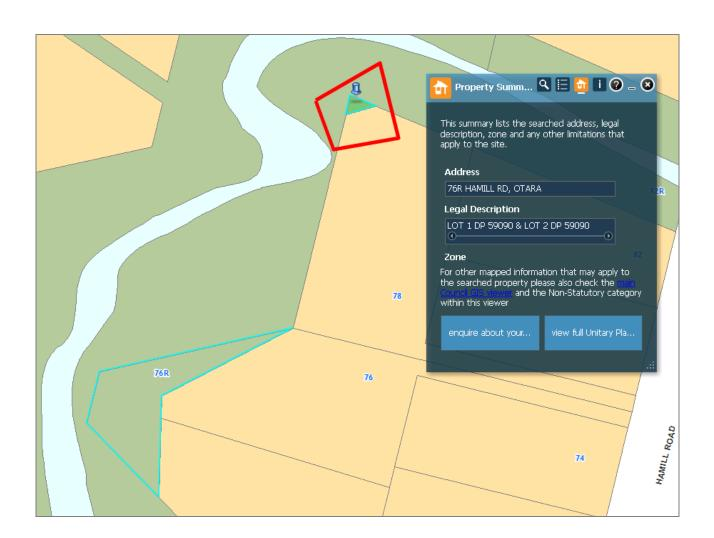


Subject Site (if	36 Myers Road, Manurewa
applicable)	
Legal Description (if	Lot 191 DP 47771
applicable)	
Description of change	Rezone to Mixed Housing Suburban zone



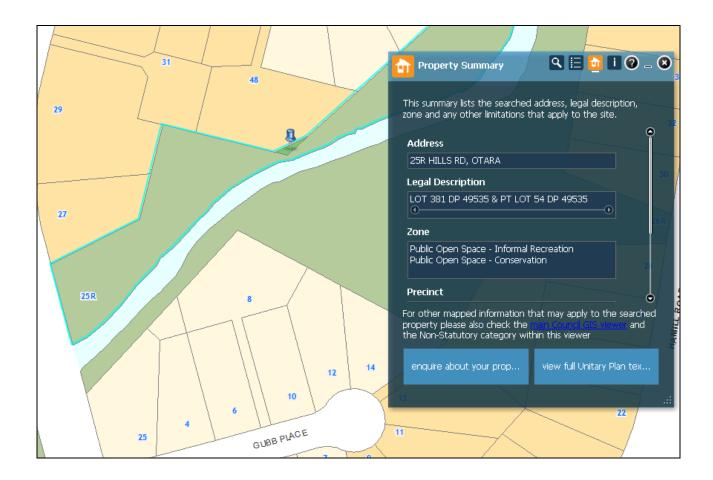


Subject Site (if applicable)	76R HAMILL RD, OTARA
Legal Description (if applicable)	LOT 1 DP 59090 & LOT 2 DP 59090
Description of change	Rezone corner parcel to Public Open Space - Informal Recreation zone



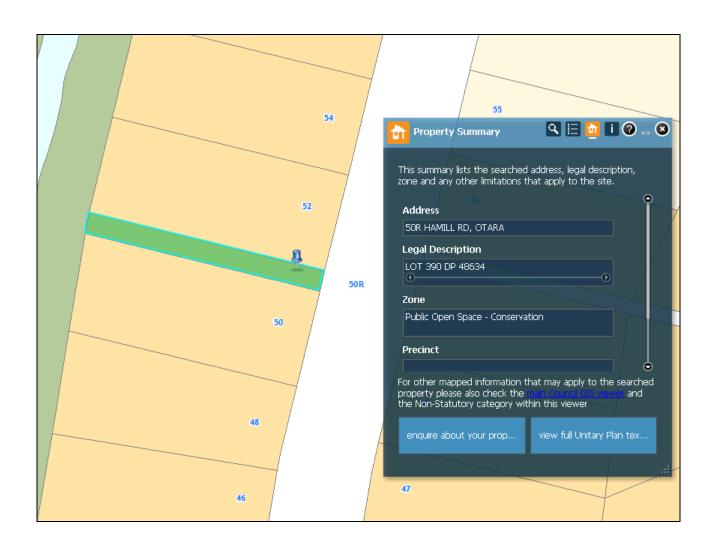


Subject Site (if applicable)	25R HILLS RD, OTARA
Legal Description (if applicable)	LOT 381 DP 49535 & PT LOT 54 DP 49535
Description of change	Rezone corner parcel to Public Open Space – Informal Recreation zone.





Subject Site (if applicable)	50R HAMILL RD, OTARA
Legal Description (if applicable)	LOT 390 DP 48634
Description of change	Rezone to Public Open Space – Informal Recreation zone.



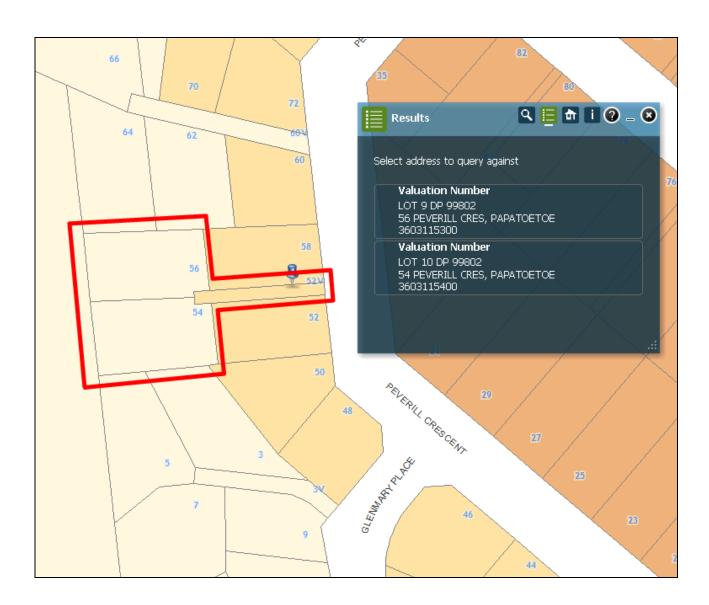


Subject Site (if	46, 48, 50, 56, 58, 64 66, 72, 74, 76 ALABASTER DRV,
applicable)	PAPATOETOE
Legal Description (if	Lot 372 DP 92498, Lot 275 DP 92789, Lot 280 DP 92786, Lot 285 DP
applicable)	92790
Description of change	Rezone the driveways of these properties to Single House zone.



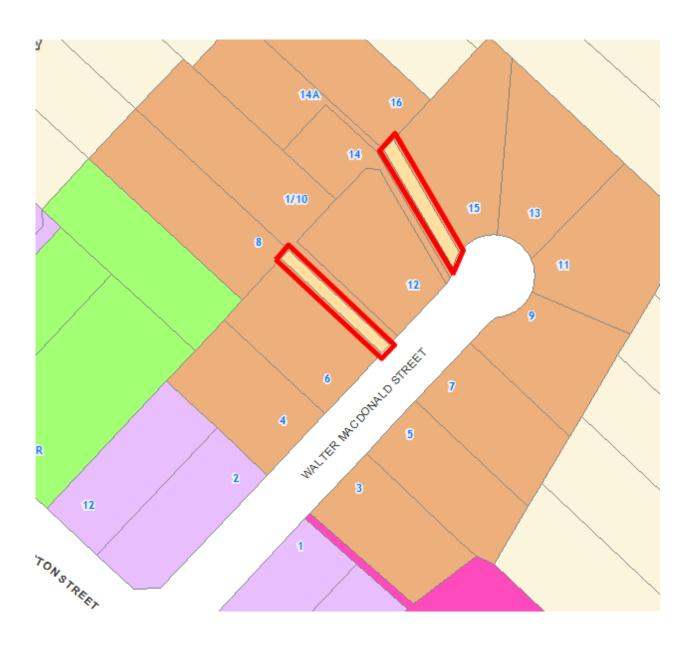


Subject Site (if	54 PEVERILL CRES, PAPATOETOE
applicable)	56 PEVERILL CRES, PAPATOETOE
Legal Description (if	Lot 10 DP 99802
applicable)	Lot 9 DP 99802
Description of change	Rezone the common driveway between these properties to Single
	House zone.





Subject Site (if applicable)	Near 12 Walter MacDonald Street
Legal Description (if	Lot 16 DP48322
applicable)	Lot 19 DP48322
Description of change	Rezone both driveways from 'Mixed Housing Suburban' into 'Mixed Housing Urban'



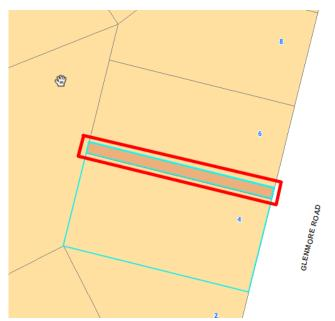


Subject Site (if applicable)	419V Bucklands Beach Road
Legal Description (if applicable)	Lot 4 DP 425387
Description of change	Rezone driveway from 'Mixed Housing Suburban' into 'Single House'





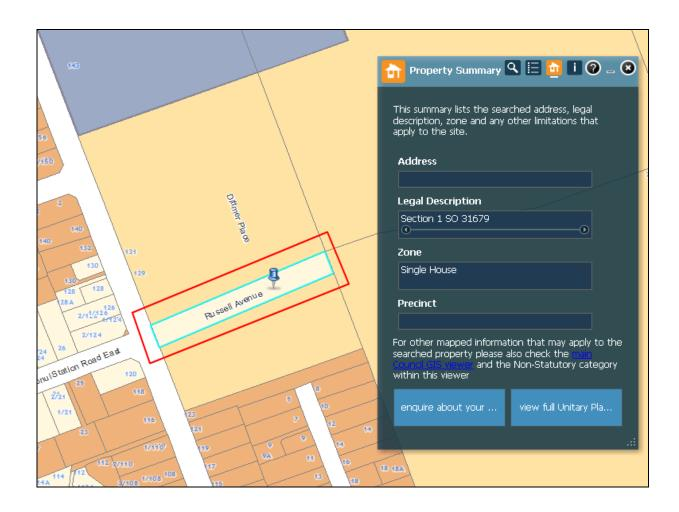
Subject Site (if applicable)	4 Glenmore Road
Legal Description (if applicable)	LOT 10 DP 49302 & LOT 10 DP 52405
Description of change	Rezone parcel to 'Mixed Housing Suburban'





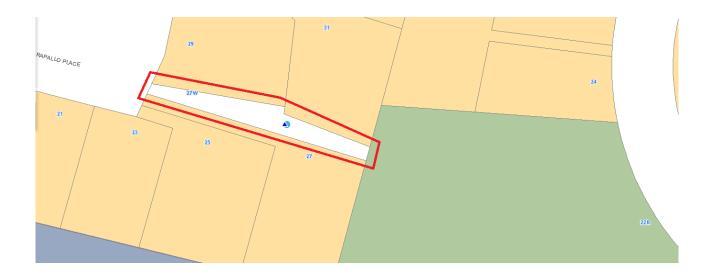


Subject Site (if applicable)	Russell Avenue
Legal Description (if	Section 1 SO 31679
applicable)	
Description of change	Rezone from single house to road as shown in Attachment 794



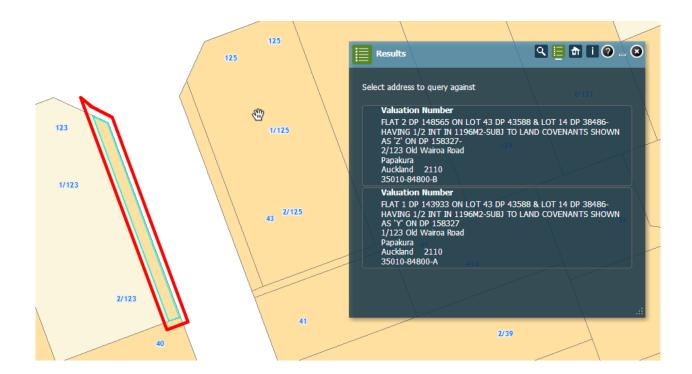


Subject Site (if	27W Rapallo Place
applicable)	
Legal Description (if	Lot 10 DP 78780
applicable)	
Description of change	Parcel change zoning from 'Road' into 'Open Space – Informal
	Recreation'



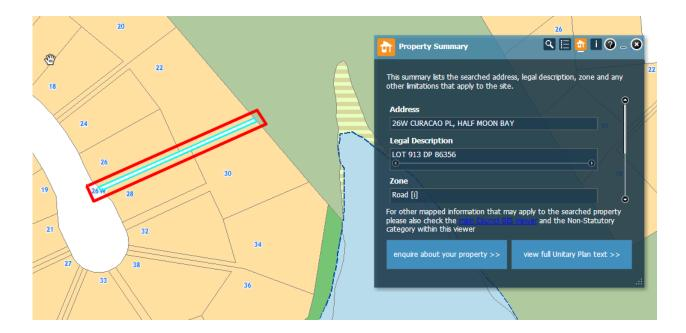


Subject Site (if applicable)	1/123, 2/123 Old Wairoa Road, Papakura
Legal Description (if applicable)	Lot 43 DP43588
Description of change	Zoning for this parcel should be 'Single House'. It is currently zoned as 'Mixed Housing Suburban'.



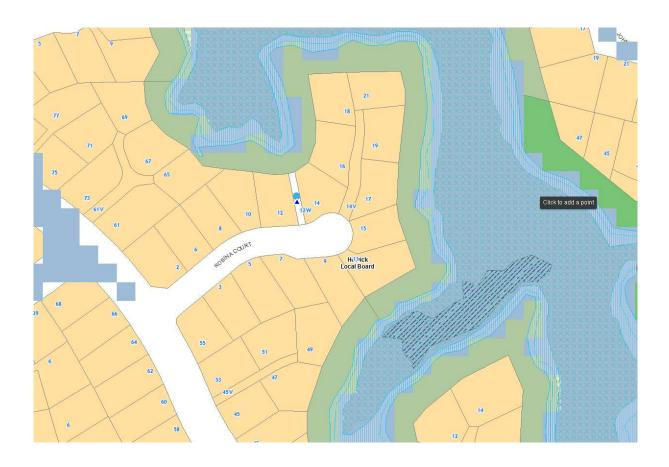


Subject Site (if applicable)	26W CURACAO PL, HALF MOON BAY
Legal Description (if applicable)	LOT 913 DP 86356
Description of change	Parcel change zoning from 'Road' into 'Public Open Space – Informal Recreation'





Subject Site (if applicable)	12W Robina Court
Legal Description (if applicable)	LOT 304 DP 156849
Description of change	Rezone parcel into Public Open Space-Informal Recreation.



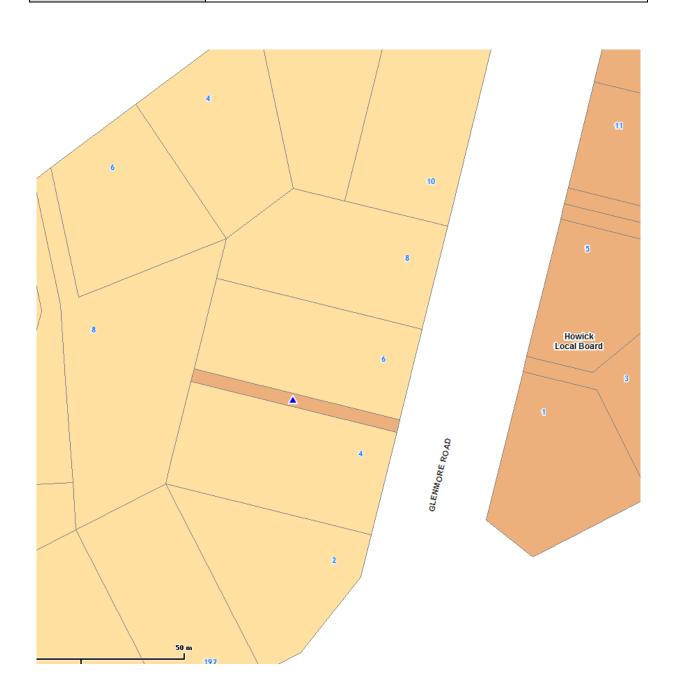


Subject Site (if applicable)	21R and 33R Edgewater Drive, Howick
Legal Description (if applicable)	LOT 4 DP 452564 and LOT 3 DP 350331
Description of change	Parcel change zoning from 'Mixed Housing Suburban' to OPS Informal Recreation.





Subject Site (if applicable)	Near 6 Glenmore Road
Legal Description (if applicable)	LOT 10 DP 49302 & LOT 10 DP 52405
Description of change	Rezone parcel into Mixed Housing Urban.





Subject Site (if applicable)	50 & 56 Keppoch Crt, Howick
Legal Description (if applicable)	LOT 70 DP 166090 & LOT 73 DP 166090
Description of change	Driveway change zoning from 'Mixed Housing Suburban' into 'Mixed Housing Urban'.





Subject Site (if applicable)	140R Grammar School Road
Legal Description (if applicable)	Pt Allotment 281 PSH OF Pakuranga
Description of change	Driveway change zoning from 'Mixed Housing Suburban' into 'Special Purpose'.



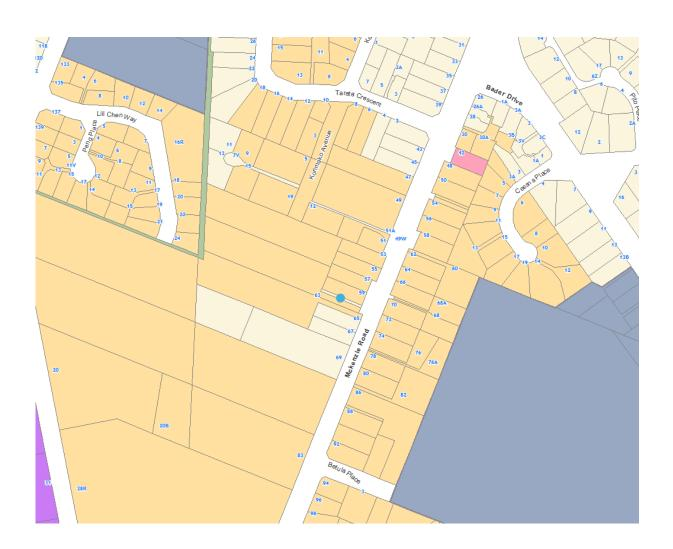


Subject Site (if applicable)	Near 15 Coronation Road, Manukau
Legal Description (if applicable)	Section 1 SO 55577
Description of change	Rezone parcel into 'Mixed Housing Urban'.





Subject Site (if applicable)	Near 59 McKenzie Road, Mangere Bridge
Legal Description (if applicable)	PT Lot 2 DP 36974 & LOT 2 DP 50573
Description of change	Parcel should be zoned into 'Mixed Housing Suburban'.





Subject Site (if applicable)	41R Opawa Crescent
Legal Description (if applicable)	LOT 26 DP 207607
Description of change	Rezone parcel into 'Public Open Space-Conservation'.



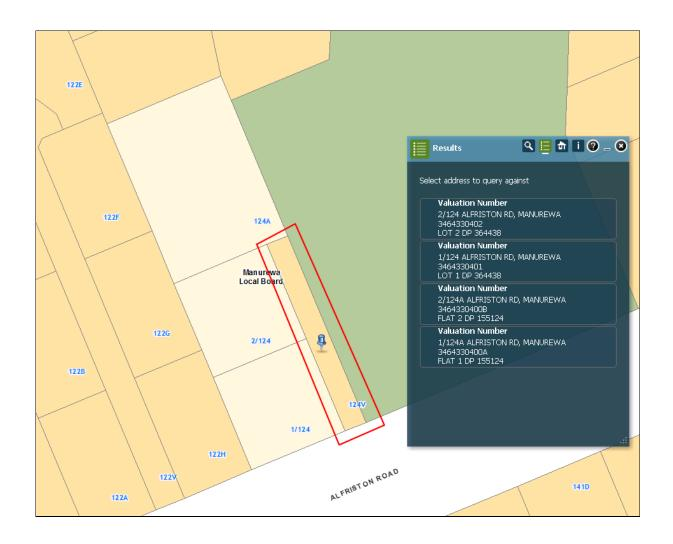


Subject Site (if applicable)	Near 46 Tomes Lane
Legal Description (if applicable)	Lot 14 DP 355461 & LOT 10 DP 156745
Description of change	Rezone parcel into 'Single House'.



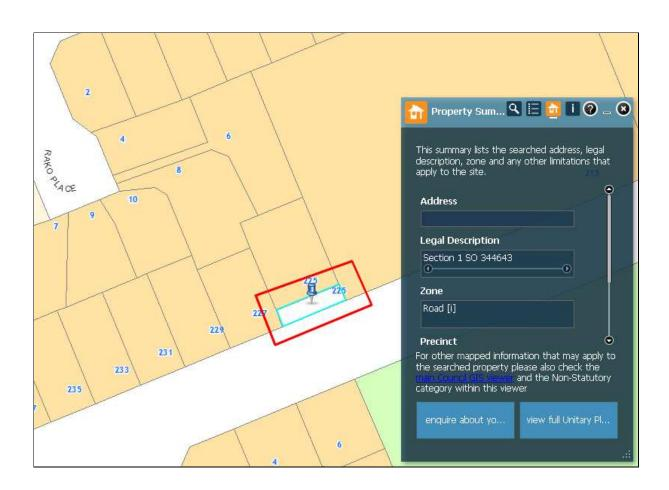


Subject Site (if applicable)	124V Alfriston Road, Manurewa
Legal Description (if applicable)	Lot 3 DP 151506
Description of change	Change zoning of the this parcel (driveway) to 'Single House'.



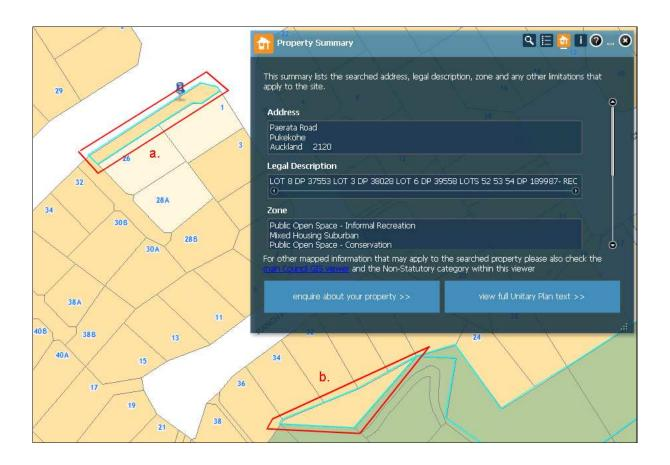


Subject Site (if applicable)	225 Weymouth Road, Manurewa
Legal Description (if applicable)	Section 1 SO 344643
Description of change	Change zoning of this parcel to 'Mixed Housing Suburban'.



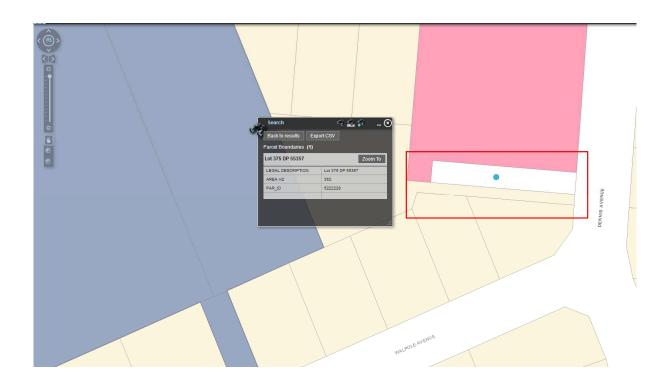


Subject Site (if applicable)	Parcel next to 1 Ranch Place, Pukekohe and the one next to 32 Ranch Place
Legal Description (if applicable)	a. Lot 52 DP 189987 b. Lot 53 DP 189987
Description of change	Appropriate zoning for is 'Public Open Space – Informal Recreation'.



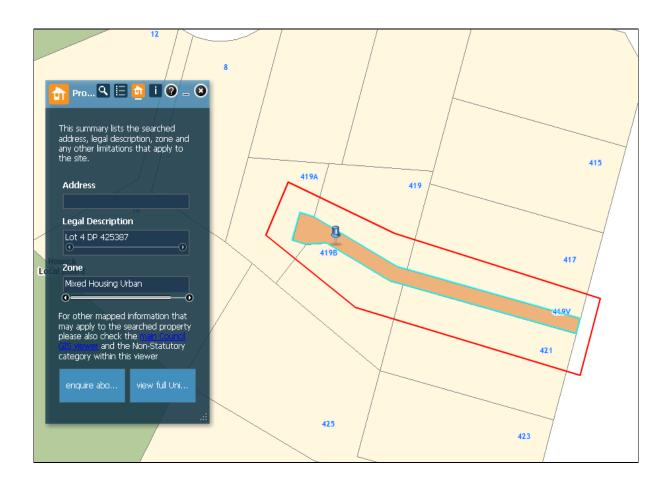


Subject Site (if applicable)	71 Grande Vue Road, Hill Park
Legal Description (if applicable)	Lot 375 DP 55357
Description of change	Property currently is not zoned. Should be zoned neighbourhood centre.





Subject Site (if applicable)	421 Bucklands Beach Rd, Bucklands Beach
Legal Description (if applicable)	Lot 4 DP 425387
Description of change	Change zoning of the driveway to 'Single House'.



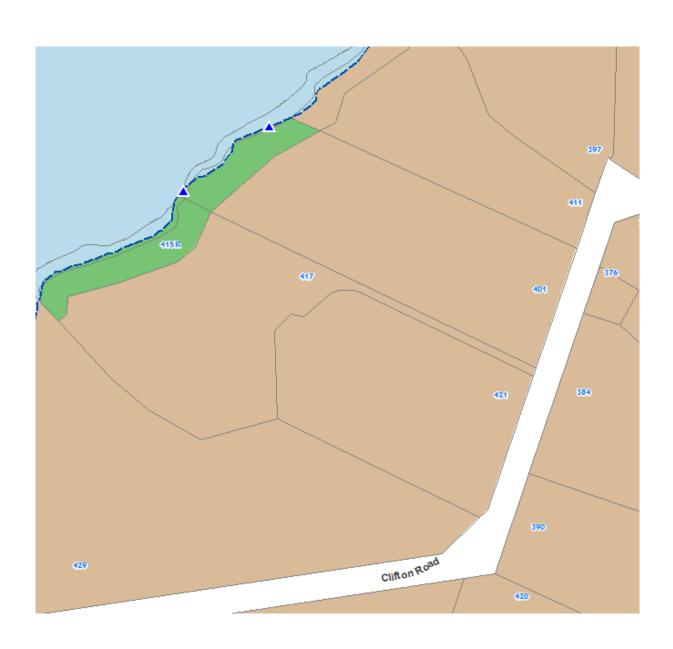


Subject Site (if applicable)	Near 12 Walter MacDonald Street
Legal Description (if applicable)	Lot 16 DP48322 and Lot 19 DP48322
Description of change	Change zoning of the two parcels to 'Mixed Housing Urban'.



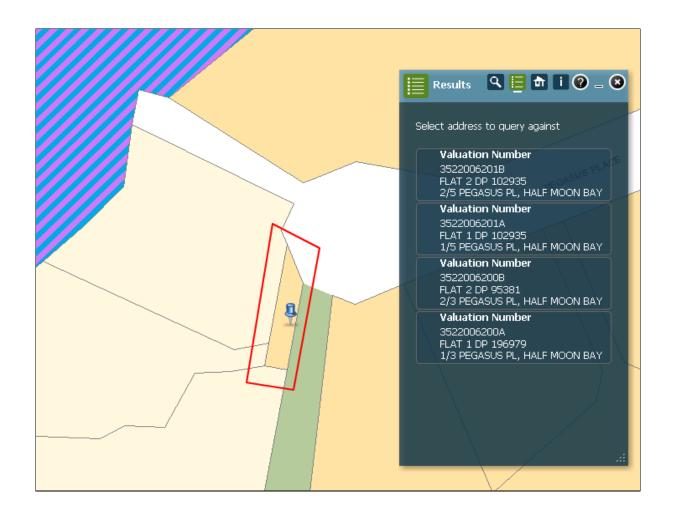


Subject Site (if	401 Clifton Road, Whitford
applicable)	
Legal Description (if	LOT 3 DP 155551 & LOT 3 DP 191785 & LOT 3 DP 311588
applicable)	
Description of change	Change zoning of the 2 areas to 'Public Open Space Conservation'.



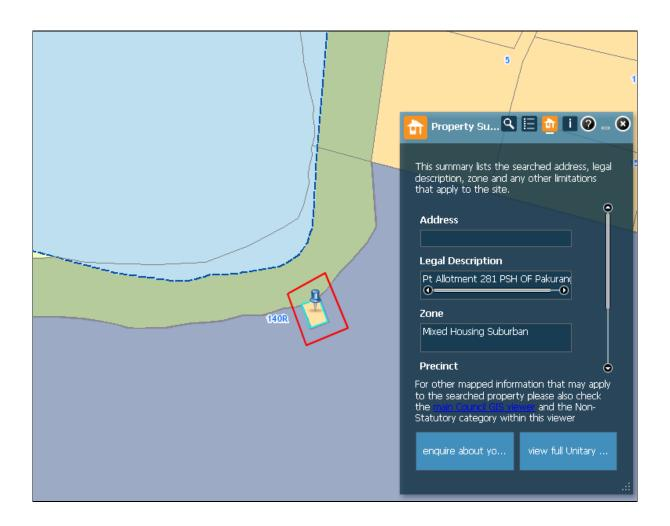


Subject Site (if applicable)	3 Pegasus Place, Half Moon Bay
Legal Description (if applicable)	Lot 4 DP 97280
Description of change	This parcel is the common driveway for the flats at 3 & 5 Pegasus Place. As such it's correct zoning would be 'Single House'.



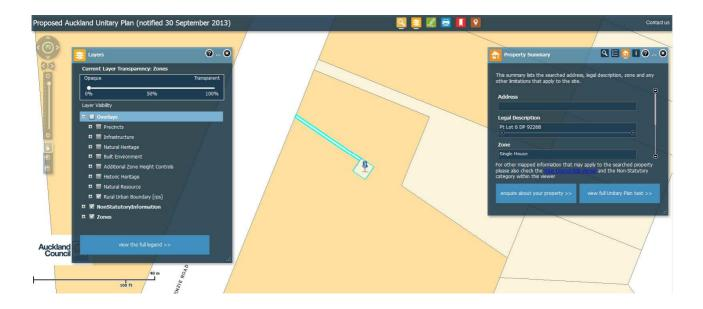


Subject Site (if applicable)	140S Pakuranga Rd, Pakuranga
Legal Description (if applicable)	Pt Allotment 281 PSH OF Pakuranga
Description of change	Change zoning of this parcel to 'School'.





Subject Site (if applicable)	142 R McKenzie Road, Mangere
Legal Description (if applicable)	Lot 6 DP 92268 and PT Lot 6 DP 92268
Description of change	Change zoning of these parcels to 'Mixed Housing Suburban'



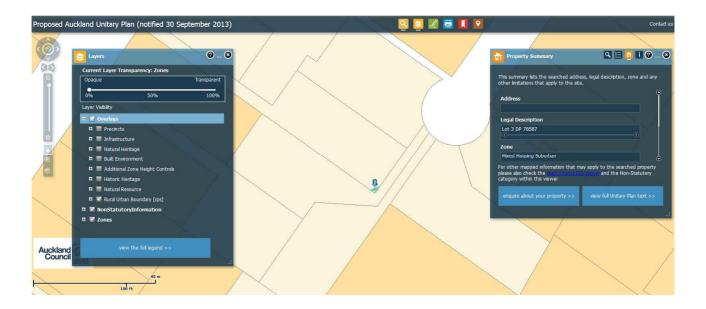


Subject Site (if applicable)	1 Skipton Street, Mangere East
Legal Description (if applicable)	Section 2 SO 397812
Description of change	Change zoning of this parcel to 'Mixed Housing Suburban'





Subject Site (if applicable)	27a Central Avenue, Otara
Legal Description (if applicable)	Lot 3 DP 78587
Description of change	Change zoning of this parcel from 'Mixed Housing Suburban' to 'Single House'



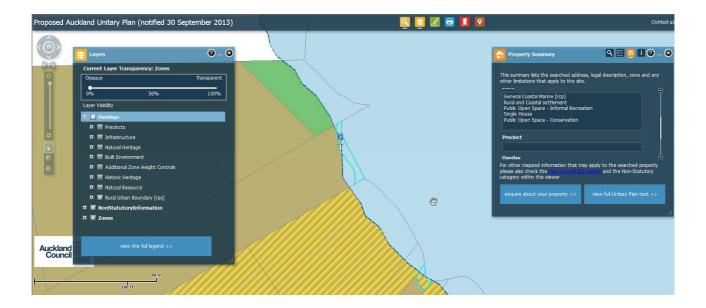


Subject Site (if applicable)	21R LYNETTE PL, MANGERE
Legal Description (if applicable)	Lot 48 DP 55908
Description of change	Change zoning of this parcel from 'Mixed Housing Suburban' to 'Single House'



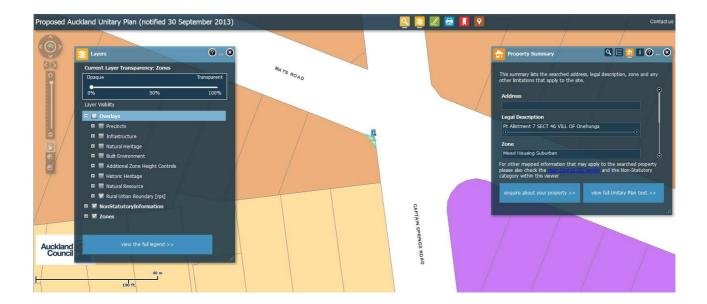


Subject Site (if applicable)	130A Wattle Bay Road
Legal Description (if applicable)	PT Lot 1 DP 42177
Description of change	Change zoning of this parcel from "Single House" to "Rural Coastal"



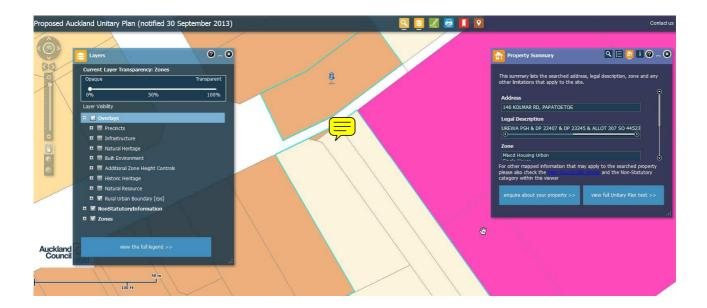


Subject Site (if applicable)	75 Mays Road Te Papapa
Legal Description (if applicable)	Pt Allotment 7 SECT 46 VILL OF Onehunga
Description of change	Change zoning of this parcel from 'Mixed Housing Suburban' to 'Road





Subject Site (if applicable)	146 KOLMAR RD, PAPATOETOE
Legal Description (if applicable)	LOT 43 DP 22407 & LOT 48 DP 22407 & ALLOT 37 22407 MANUREWA PSH & DP 22407 & DP 23245 & ALLOT 307 SO 44523
Description of change	Change zoning of this parcel from 'Mixed Housing Urban' to 'Single House'





Subject Site (if applicable)	140S Pakuranga Road, Pakuranga
Legal Description (if	PT LOT 1 DP 37727 & LOT 2 DP 37727 & LOT 1 DP 39094 & PT
applicable)	LOT 12 DP 14882 & PT ALLOT 281 SO 36241 PAKURANGA PSH
Description of change	Change zoning of this to POS – informal recreation

